Segregate or Integrate for Multifunctionality and Sustained Change Through Rubber-Based Agroforestry in Indonesia and China

Meine van Noordwijk, Hesti Lestari Tata, Jianchu Xu, Sonya Dewi, and Peter A. Minang

Abstract Rubber (*Hevea brasiliensis* L.) production systems have conserved forest biodiversity in some parts of Asia and are a threat elsewhere. A holistic view on these two sides of the coin is needed. The roles planted trees and agroforestry play in the transformation of lives and landscapes depend on the stage of "forest transition" and the spatial configuration, segregation or integration, of the landscape. "Forest transitions" need to be understood at the level of the actual *pattern* of change, (one level up) at the level of *drivers* of change, and (one level down) at the level of *consequences* for ecosystem goods and services. To close the loop on a *feedback* mechanism, forest transitions also need to be understood at the level of mechanisms that link desirable or undesirable consequences of changes in tree cover to the drivers, providing positive or negative feedback. "Forest ecosystem services" can be partially fulfilled by agroforests as a form of domesticated forest. We revisit the theoretical framing of agroforests as part of forest transition and discuss a case study of the rise and decline of complex rubber agroforests in lowland

M. van Noordwijk (🖂) • S. Dewi Southeast Asia, World Agroforestry Centre (ICRAF), Bogor, Indonesia e-mail: m.vannoordwijk@cgiar.org; s.dewi@cgiar.org

H.L. Tata Southeast Asia, World Agroforestry Centre (ICRAF), Bogor, Indonesia

Forestry Research and Development Agency (FORDA), Bogor, Indonesia e-mail: h.tata@cgiar.org

J. Xu East Asia node, World Agroforestry Centre (ICRAF), Kunming, China e-mail: j.xu@cgiar.org

P.A. Minang ASB Partnership for Tropical Forest Margins, World Agroforestry Centre (ICRAF), Nairobi, Kenya e-mail: p.minang@cgiar.org

P.K.R. Nair and D. Garrity (eds.), Agroforestry - The Future of Global Land Use, Advances in Agroforestry 9, DOI 10.1007/978-94-007-4676-3_8, © Springer Science+Business Media Dordrecht 2012 69

Manuscript version of [Please quote as such]: van Noordwijk M, Tata H L, Xu J, Dewi S and Minang P, 2012. Segregate or integrate for multifunctionality and sustained change through rubber-based agroforestry in Indonesia and China. In: Agroforestry: The Future of Global Land Use. Nair PKR and Garrity DP (eds.), Springer, The Netherlands pp 69-104

Segregate or integrate for multifunctionality and sustained change through landscape agroforestry involving rubber in Indonesia and China

Meine van Noordwijk¹, Hesti Lestari Tata^{1,2}, Jianchu Xu³, Sonya Dewi¹ and Peter Minang⁴

- 1. World Agroforestry Centre (ICRAF), Bogor, Indonesia
- 2. Forestry Research and Development Agency (FORDA), Bogor, Indonesia
- 3. World Agroforestry Centre (ICRAF), Kunming China
- 4. World Agroforestry Centre (ICRAF), Nairobi, Kenya

Email contacts: <u>m.vannoordwijk@cgiar.org</u> (corresponding author), <u>h.tata@cgiar.org</u>, j.xu@cgiar.org, <u>s.dewi@cgiar.org</u> and <u>p.minang@cgiar.org</u>

Abstract:

Rubber (Hevea brasiliensis L.) production systems have conserved forest biodiversity in some parts of Asia and are a threat elsewhere. A holistic view on these two sides of the coin is needed. The roles planted trees and agroforestry play in the transformation of lives and landscapes depend on the stage of "forest transition" and the spatial configuration, segregation or integration, of the landscape. "Forest transitions" need to be understood at the level of the actual *pattern* of change, (one level up) at the level of *drivers* of change, and (one level down) at the level of *consequences* for ecosystem goods and services. To close the loop on a *feedback* mechanism, forest transitions also need to be understood at the level of mechanisms that link desirable or undesirable consequences of changes in tree cover to the drivers, providing positive or negative feedback. "Forest ecosystem services" can be partially fulfilled by agroforests as a form of domesticated forest. We revisit the theoretical framing of agroforests as part of forest transition and discuss a case study of the rise and decline of complex rubber agroforests in lowland Sumatra (Indonesia), and the recent expansion of monoculture rubber in China replacing agoforestry systems. Both cases indicate a complex of driving and conditioning factors, but also a current lack of incentives to reverse the trend towards landscape segregation. Complex agroforests represent an intermediate stage of intensification, between natural forest and homegarden, and may occupy an intermediate stage in the way landscapes develop under the influence of land users and other stakeholders. Although complex agroforests represent considerable value (biodiversity and carbon stocks) of relevance to external stakeholders, incentive systems for the land users need to match these values, otherwise these systems will disappear when more intensified and simplified tree crop systems take over. Current analysis of the choices in land sparing versus land sharing, and segregation versus integration, emphasize the convex or concave nature of the bi-functional tradeoff curves.

Keywords: biodiversity, complex agroforest, swidden, sustainagility, tradeoffs, tree regeneration

Introduction

Multifunctionality through integration or segregation

The title of this book suggests that agroforestry may be the future of land use in at least some parts of the world. In other parts of the world it is or is on its way to be part of the history of land use. The rise, decline and continued dynamics of any land use respond to drivers, consequences and feedback mechanisms. In the context of the debate on sustainability of meeting the ever-increasing demand for food, feed and fiber production (Tilman *et al.* 2002) and the similarly increasing scarcity and expres-

sed value of environmental integrity (Kumar 2010), the potential role of complex agroforests and other land use of "intermediate intensity" has caught the attention of researchers (Vandermeer et al. 1998; Swift et al. 2004; Schroth et al. 2004; Michon et al. 2007; Scherr and McNeely 2007; Steffan-Dewenter et al. 2007). Such agroforests may serve as an integrated, multifunctional or "land sharing" solution (Jackson et al. 2010; Tomich et al. 2001) and form an alternative or complement to the segregated "land sparing" approach of agricultural intensification and simplification based on substituting ecological functions by technical means and external inputs (Sanchez 1994; Green et al. 2005). In its crudest and simplest form, the hypothesis suggests that intensification will increase supply and decrease farm-gate prices, leading to recovery or avoided clearance of forest and abandonment of marginal land; investment in agricultural intensification might thus, if the hypothesis were true, directly lead to biodiversity conservation and qualify for REDD+ funding (under emerging schemes to Reduce Emissions from Deforestation and Degradation, Minang et al. this volume). Evidence supporting the hypothesis is mostly indirect (Angelsen and Kaimowitz 2001; Rudel et al. 2009) and contradictory effects at intermediate scale profitable forms of intensification attracting migrants to forest margins - exist, but intensification may still be a *necessary though* not sufficient condition for biodiversity, watershed and carbon stock conservation (van Noordwijk et al. 1995; Tomich et al. 2001), depending on the direct negative consequences of intensification.

A rapidly increasing literature quantifies the tradeoffs between productivity and ecosystem services at various scales (Polasky *et al.* 2005; Woltman *et al.* 2007; Nelson *et al.* 2009; Perfecto *et al.* 2009; Shaw 2009; Fischer *et al.* 2010; Phalan *et al.* 2011). Beyond the efficiency and persistence scales of such studies, however, the "sustainagility" aspects of maintaining the options and resource base for continued change (Verchot *et al.* 2007; Jackson *et al.* 2010) also need attention. As output per ha will have to

keep increasing to match growing demand, however, an input-based operational definition of land use intensity is needed before dynamic hypotheses on the relationship of intensification with output per ha and other functions can be quantitatively tested (van Noordwijk and Budidarsono, 2008). Van Noordwijk et al.^{11,12} analyzed whether a "segregate" or an "integrate" choice would achieve more of a fixed production goal plus a maximized biodiversity goal on a limited area of land. The equations suggest a simple quantitative criterion: if the tradeoff curve between productivity and biodiversity is concave, spatial segregation of functions and specialization is the better choice; if the tradeoff function is convex. integrated solutions to multifunctionality targets are attractive, at least from a planners' perspective. In this chapter we will revisit this theoretical framing in the light of the "land pressure" that exists as human needs for both goods and services keep growing, and discuss two case studies from Asia, both involving rubber (Hevea brasiliensis L.) but in different types of agroforestry systems, one complex and one simple, with different consequences surrounding on biodiversity.

Simple or complex agroforestry systems: innovation and multifunctionality

Joshi et al. (2003, 2005) and Pretty et al. (2006) explicitly discussed the type of progress in productivity that is possible in resourceconserving agriculture. Simple systems are in general easier to improve than complex ones and tend to have higher growth rates, making them more interesting for investors (McNerney et al. 2011). Simple systems, however, tend in general to become more complex over time and may get bogged down by complexity, in the same way as tree growth slows down with increased maintenance costs of existing biomass. In research on technological progress, empirical scaling laws suggest that per doubling of cumulative production costs per unit production decrease with typically around 20% (for coal plants 12%, ethanol production 20%, photovoltaic cells 23%, and transistors 43% as analyzed by McNerney et al. 2011). From a

producer perspective, the negative exponential decline in costs reflects a decreasing rate of success in innovations, unless market demand keeps growing exponentially at rates faster than the cost decline. Most agricultural or forest products no longer match this type of efficiency gain, and their production cannot keep up with increases in industrial wage rates.

In agriculture, long-term trends towards declining farm-gate prices for primary products imply that labor efficiency has to keep increasing. Recent increases in food prices show that the pattern is not a monotone decrease, however. In ecology, the relationship between complexity and dynamic properties ("stability") has been studied for more than four decades (May 2001), and has led to a redefinition and cross-scale refinement of both complexity and "dynamic stability" concepts. It may not be particularly productive to ask whether "complex agroforests" are superior or inferior to simple tree crop production systems unless we can be sure of the evaluation perspective, but we can try to understand the conditions under which they emerge in the landscape, and the drivers of their subsequent decline. For resources with a dominantly local use pattern the farmgate value per unit product decreases with its frequency of occurrence, and this implies that a diverse portfolio is more valued than a specialized one, supporting the emergence of fine-grained landscape mosaics. For products with a national or global market where demand is not easily satisfied in local production, farmgate value per unit product increases with frequency of occurrence if there are "economies of scale" linked to transport, processing, knowhow, and social linkages along the value chain. A shift from local to national and global markets thus induces loss of globally relevant diversity and coarsening of landscape mosaics.

Forest transition and the rise and decline of agroforests

While at continental scale Asia has turned the corner on "forest transition" (Rudel *et al.* 2005) and has reported an increase in forest area during the last decade (FAO, 2010), the net

increase does not imply that gross deforestation and forest conversion have been brought under control (Meyfroidt and Lambin, 2011). Countries with increasing forest areas have increased their external footprint (net balance of imported and exported agricultural plus forestry products converted to area using national statistics on productivity) by an average 50% of the reported domestic forest increase (Meyfroidt and Lambin 2009; Meyfroidt et al. 2010; Minang et al. 2010). Planted tree cover replacing natural forest can occur in a gradual process of agroforest development (early stages of "forest domestication" sensu Michon et al. 2007), by direct replacement of natural forest by plantation forestry or tree crop development, and/or after a phase of "degraded land" with low tree cover (Fig. 1A). The various components of the "tree cover transition" may not spatially move at the same rate, as a recent study in peri-urban trends in Tanzania showed (Ahrends et al. 2010), and the zone with "intermediate, low tree cover" stages can expand and contract as a consequence. Tree planting is, however, more likely at some distance from the forest edge (Santos-Martin et al. 2011), as (illegal) extraction is more profitable than growing trees and tending them.

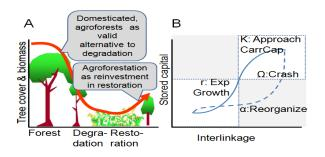


Figure 1A. Tree cover transitions as temporal and spatial model with two primary roles for agroforestry (Van Noordwijk *et al.* 1995a); B. 8-shaped dynamics of stored capital and interlinkage of systems in their r, K and Ω/α phases of growth, saturation and crash/reorganization

Non-linear system dynamics and punctuated change

Changes in land use may follow a gradual incremental pattern, increasing or decreasing

tree cover, or have an episodic, punctuated, transformational character (Fig. 1B). The 8shaped looping of stored capital and component linkage as proposed by the Resilience Alliance (Folke et al. 2004; Chapin et al. 2009) suggests that there are three major stages: an exponential growth phase from a low and slow start (rphase), a gradual and asymptotic approach to the "carrying capacity" for current technology environment (K-phase) and and а crash/reorganization (Ω/α -phase) stage that resets the clock. The postulated increase in interlinkage can be understood to operate across ecological, social, economic, and policy aspects. It is based on fine tuning of relations around a new production system and increasing resource use efficiency with a diminishing-returns type approach to the carrying capacity of the environment for the type of resource use.

Such 8-shaped looping may occur in systems at different scales. Relevant to our current discussion are three of such scales:

- A. The (agro)forest patch and its processes of maturation and rejuvenation,
- B. The adoption of a certain land use system in a landscape or regional economy,
- C. Societies in their development from frontier patterns of resource extraction to fully interlinked systems where social and environmental links are appreciated and reflected in functioning institutions.

While we will focus on level B, the biodiversity aspects of A, and policy implications of C reflect two other non-linear systems of interaction.

At level A, a forest patch cycles through rphases (pioneers, exponential growth), K-phase (gradual approach towards carrying capacity and strong inter-linkage) interrupted by crash and reorganization Ω/α phases, while the forest as a whole may be in a steady state. Rubber's natural habitat is the species-rich Amazonian rainforests, mostly along rivers in forests that are frequently disturbed where *H. brasiliensis* is a pioneer species surviving into mature secondary forest stage. In parts of Asia, rubber after introduction naturalized into similar habitat and came to be cultivated as part of a diverse forest system (Gouyon *et al.* 1993; Salafsky 1994; Dove 2000). Patch-level, internal rejuvenation is also possible in rubber agroforests (Wibawa *et al.* 2005), replacing the field-level rotational cycle, with associated benefits for maintenance of tree diversity at plot scale as well as continued income and avoiding dependence on financial investment in a replanting cycle.

At level B the adoption of new land use systems normally has a slow start where local evidence that it works and is attractive needs to be built up before widespread use follows. Expressed against time, adoption curves are often Sshaped, but in Fig.1B, the "stored capital" or area allocated to a certain land use is plotted against the degree of linkage. The "linkage" dimension reflects the need for any land use, and thus also agroforestry, to match:

- a) knowledge and technology to deal with the biophysical constraints of the production environment,
- b) the surrounding ecology (including pest/disease, pollinator, dispersal relations as well as lateral flows of soil, water, wind or fire),
- c) the economic land/labor relationship and demands for domestic consumption and/or external markets,
- d) social systems that relate to land/labor relations, access to resources, management of conflicts and jealousy,
- e) governance systems that control resource access, permits for market access, taxes and subsidies and
- f) infrastructure that influences accessibility of markets and processing facilities.

All of these can be involved in the positive feedback loops that start a period of exponential growth. Ecological factors (b) and socioeconomic (c, d, and e) can also involve in the negative feedback processes that lead to the gradual approach of a saturation level. It is unlikely that all these six types of relations (with human, natural, financial, social, political, and physical capitals) develop in one go. Any of the six categories can be a primary constraint to the use of trees in productive agroforestry systems (Roshetko *et al.* 2008; van Noordwijk *et al.* 2008a). In some cases the land use system "collapses" ecologically as pest and diseases catch up or due to market oversupply, but a more gradual replacement by better alternatives is also possible; there may be issues of definition and terminology whether the "something better" is a new variant of the same, or a new land use system.

At level C, the expansion of human use of natural habitat and emergence of associated governance, resource access, and tenure systems reflect the values of wider society. The objectives of a pioneer-to-mature society may emerge in a sequence such as:

- a) resource extraction to support national income (and political elites) with limited local connectivity,
- b) economic growth or the initiation/expansion of value chains that benefit the wider economy (creating employment and capturable value downstream),
- c) social welfare in the political center of power which may include concerns over flooding of cities by rural poor,
- d) social welfare in the political periphery of marginally productive landscape, and/or
- e) environmental integrity and its impacts on water flows, biodiversity and/or greenhouse gas emissions.

The environmental policy category is the most recent concern and its role relative to the social and economic ones is still contested. The balance between these objectives tends to change with time, with considerable change during the lifetime of trees. Punctuated change (Ω/α) may occur through "revolutions" or "reformation" episodes in autocratic systems, or in a more regulated election cycle in democratic arrangements.

At the interface of issue scales A, B, and C, agroforests are currently understood to be an intermediate stage in intensification in a spatial as well as temporal sense. They occur somewhere along the homegarden – natural forest spatial gradient around villages, depending on topography and the settlement

pattern (with settlement and landscape access via valleys and settlement and transport via ridges as two extremes, found in different parts of Asia. When landscape patterns are subject to intensification (Fig. 2), changes in landscape components are interlinked (Fig. 3). Agroforests may represent a transient temporal stage in landscape intensification, with the opportunity (or threat) of replacement by more specialized monocultural tree crop systems in response to opportunity, unless innovations economic towards higher labor efficiency remain feasible and are utilized. Data on typical labor use per ha of different land use systems, together with dependency ratio (fraction of non-working members of the human population) and fraction of agricultural work of the labor force, can be used to calculate an equilibrium human population density for the main land uses (Murdiyarso et al. 2002). Strong correlations between landscape topography, human population density and dominant land use (Hadi Noordwijk 2005) suggest that and van agricultural intensification should be understood alongside demographic transitions and a switch to urban or service sector employment.

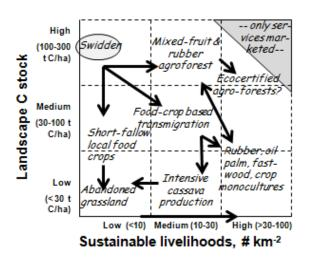
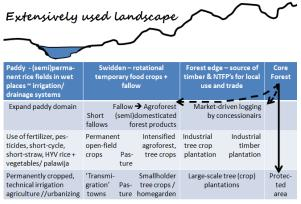


Figure 2. Historical patterns of land use change in lowland humid tropics of SE Asia with market-oriented agroforests leading the change away from subsistence local food production (source: van Noordwijk *et al.* 2009)



Fully intensified landscape components

Figure 3. Schematic transect of a landscape toposequence in (sub)humid Asia in four stages of intensification and the "intermediate" position of agroforests in spatial as well as temporal sense

Questions for the case studies

In the rest of this chapter we will contrast two case studies of dynamics in agroforestry landscapes: the current Ω/α phase of the rubber agroforest landscape of lowland Sumatra (case study in Bungo District, Jambi) following a century of r and K phase dynamics, and the expansion of monocultural plantation/simple agroforest modes of rubber production in China and adjacent Laos. Our key questions on complex agroforest as "icon" for the way development + environment can be reconciled are:

- 1. How can the spatial and temporal patterns of change involving rise and/or fall of agroforests be understood at "driver" level from an actor perspective, including opportunities for increased labor efficiency and/or productivity growth, in its ecological, social, economic and historical context?
- 2. What are consequences of these patterns for landscape multifunctionality? Are "intermediate intensity" agroforests inherently stable as a long term contribution to landscape multifunctionality that includes effective biodiversity conservation?
- 3. What incentives would be needed to balance the productive and

environmental aspects of such agroforests?

4. Are arguments for an "integrate" and "land sharing" approach to multifunctionality applicable and worthy of external support or will a more segregated approach to environmental and productive functions be more efficient in the use of land?

After describing the two cases at driver (question 1) and consequences (question 2) level, we will briefly recapitulate segregate-or-integrate theory before discussing questions 3 and 4 for the rubber case.

Sumatra case study

Pattern and drivers of one century of rubberbased livelihoods in Bungo (Jambi, Indonesia)

Bungo district is located in the lowlands and foothills of the Bukit Barisan mountain range in central Sumatra and is administratively part of Jambi province. The government land-use designation of Bungo district consists of 10% protected natural forest in the foothills, 34% production forest (logged-over), 50% agricultural lands and 6% other land-use types (settlements, rivers etc.)⁵. The agricultural landscape includes: A) remnants of the traditional upland agriculture based on fallow rotations and upland rice as staple, B) intensive rice paddy cultivation along rivers, C) complex multistrata rubber agroforest on the peneplains, D) home-gardens and E) monocultural plantations of rubber and oil palm (Elaeis guineensis Jacq.). Land-use change and increases in human population density during the last century have been distinctly non-linear (van Noordwijk 2005), with a first wave of migrants from elsewhere in Indonesia (mostly Java and northern Sumatra) arriving during 1905–1925, and a second wave starting around 1980.

The start of rubber agroforestry, a century ago, followed after Dutch conquest in 1906 which brought Jambi (and the neighbouring sultanate of Damasraya that is now part of West Sumatra province) under the control of the colonial administration and opened up the area for plantation agriculture (Locher-Scholten 1994). Up to that time swiddens for local food production had been combined with limited coffee and pepper production, traded via the Batanghari river through Jambi town, located at the most seaward inhabitable place. Rapid adoption of the newly introduced Hevea brasiliensis from Brasil ("para rubber") by smallholders in the area, initially as part of the fallow in their swidden systems transformed the landscape and beat attempts at establishing large-scale rubber plantations⁵. The area benefitted from the rubber boom of the 1920s and farmers planted so many rubber trees that non-availability of labor, not of land or trees, was the primary constraint to production. Rubber exports partly replaced rattan exports and, after the rubber trees were established and intercropped, rice became scarcer, and the province became dependent on rice imports from elsewhere in Indonesia, which it could afford owing to the price of latex. Approximately 2 kg or rice was imported to the province per kg of dry rubber exported during the first two decades after rubber introduction, and this exchange left a financial surplus. In periods of high rubber prices, migrant labor from the Kerinci mountains and/or Java added to the labor force; when rubber prices declined (and Kerinci's coffee or cinnamon boomed) the labor force went elsewhere. Sustainagility required absence of social, cultural or political restrictions to local migration. The ecophysiological flexibility of rubber, where the trees recover and gain in future productivity if not tapped, in contrast to other crops that need constant care to stay in productive condition, provided sustainagility to the farmer (Vincent et al. 2011a).

By the 1930s, Jambi became a "backwater", with most of the economy based on rubber. The Batanghari River was the dominant mode of transport. A broad-sweep summary of the last century in Bungo (Table 1) suggests that shifts in national policy context had a profound impact on developments locally, as did the global ups and downs of natural rubber prices. Prices were high after World War I, became depressed in the late 1920s by oversupply and glut in demand but increased in World War II to the level that it sparked the development of a fossil-fuel derived synthetic rubber as competitor. There have been price swings since that time related to global fossil fuel prices through its relationship with global economic mood swings, and through its effects on the choice between natural processors' and synthetic rubber. Thus, the spatial and temporal patterns of the rise of rubber agroforests can be understood from the perspective of local actors, who replaced their upland rice for rubber, but maintained the matrilineally inherited paddy rice (Otsuka et al. 2000) as basis of local food security, augmented with traded rice.

According to local custom, planting trees brought communal land under private control and a small number of tappable rubber trees was enough to establish a claim (Suyanto et al. 2003). The emphasis was thus on extensive rubber gardens, while the local rules in many villages established "fallow rotation reserves" (locally called sesap-nenek or "ancestors' bush") where tree planting was not allowed, so that after the rice was harvested, the land would return to the common pool (van Noordwijk et al. 2008b; Cramb et al. 2009). The private sector, mostly Chinese merchants from Jambi city, invested and supported rubber development by providing free seed, as the river ensured their captive market with all products passing through the town they controlled. This happened largely below the radar screen of the colonial administration, which supported a European plantation sector that largely failed to compete.

The reliance on river transport in the formative years of the rubber industry in Jambi implied a path dependency of the current value chain: processing industry is geared towards handling low quality "slab" rubber, and pays low prices for all rubber assuming that it has low quality – which proves to be a self-fulfilling prophecy. In contrast, in West Kalimantan

	А	В		С	D	Е	
Historical period	Resource	Economic grow	/th	Centre-	Decentralized	Environmental	
-	extraction			based	welfare	integrity	
				welfare			
1906		colonial power focused on		Elements of "ethical policy"			
Jambi conquest	generating econ	generating economic surplus for		slowly pay attention to			
by Dutch	home country			education			
1910-1925		Export oriented	l		Rubber boom,	All areas in	
Initial rubber		rubber industry			area attracts	reach of rivers	
expansion		transforms lives	S		migrants	get cleared for	
		and landscapes				rubber	
1925-1965		Out of the			Gradual de-	Riparian zones	
Political		mainstream			cline	become	
backwater						"jungle	
						rubber"	
1970"s National	Logging	Trans Sumatra Highway planned and imple-			Land use		
development:	concessions	mented				becomes	
logging					oriented		
1980"s National	Logging	Transmigration			towards roads		
development:	concessions		serves people				
Transmigration				m Centre			
1990"s National	Logging	Centrally		97 "Asian	National Parks try integrated		
development:	industry	controlled oil		crisis" drives conservation &			
Oil palm	transformed to	palm conces-				imited success	
	pulp and	sions & pulp/		k to rural			
	paper industry	paper industry	live	elihoods		I	
2000"s Local	for lower	Oil palm &			District	Coal mining;	
development:	valued and	pulp/ paper			government	all ex-logging	
Decentralization,	smaller trees	industry			empowered,	concessions	
Environmentalism		protected			smallholder	become fast-	
					oil palm	wood	
					increases	plantations	

Table 1. Five broad categories of policy objectives reflected in key events affecting landscape "multifunctionality" in different periods of time in Bungo district (Jambi province, Sumatra, Indonesia).

Source: 5.

where road-based transport became important in early stages of rubber establishment, factories were set up for clean sheet rubber with an associated farmgate-to-factory value chain. Changes towards price-to-quality relationship and reduced length of the farm-factory chain of intermediaries face a high resilience of status quo actors. Only in the past decade have efforts to create a more direct quality-price relationship started to change the value chain¹.

The "jungle rubber" aspect (Gouyon *et al.* 1993; de Foresta *et al.* 2000; Michon 2005) of smallholder rubber became more apparent in the 1930 -1960 period, when the area was a

political backwater. Jambi was not a front struggle runner in the for Indonesian independence and was administered as part of West Sumatra until that province fell out with national government in the late 1950s. In stark contrast to the rapid initial spread of rubber in farming communities that still were rather "remote," subsequent rubber germplasm was hardly adopted - even though a 3-to-4 fold increase in dry rubber yield per tree was achievable through clonal selection (Joshi et al. 2003; Penot⁶). In the 1990s farmers were aware of a "vellow" and "red" type of rubber, derived from material introduced by the agricultural extension service in the 1940s, but they were

not actively pursuing such germplasm known to be more productive. The substantial risk of failure of newly planted rubber, mainly due to damage by wild pigs, was quoted as the main reason (Joshi et al. 2003). The transition to planting material that has any appreciable cost and is planted at final density with low tolerance of loss proved to be more difficult (Williams et al. 2001) than the initial adoption of an exotic alternative to local latex-producing trees. When the use of fire in land clearing became controversial in the 1990s (Stolle et al. 2003), techniques based on large-sized planting material became popular, with some effort to obtain seedlings from grafted rubber plantations, but with unclear genetic status of the material planted (Vincent et al. 2011b; Wibawa et al. 2005). The use of fire in land clearing is considered essential by farmers who want to plant an upland rice crop in the first year with the rubber (Ketterings et al. 1998), partly because it mobilizes organic soil phosphorus pools (Ketterings et al. 2002); it may lead to high within-field erosion and sediment transport, without much loss beyond field borders (Rodenburg et al. 2003).

Nonlinear changes in context: rise and decline

The big changes of the past three decades can be traced back to key changes in national policies: the policies surrounding logging concessions, development of the Trans Sumatra Highway and its impacts on economic geography, especially where the road cut across different river systems, rather than follow the course of the Demographic river. change came with transmigration projects starting in the 1970s. The new economic activities and labor force, mostly from Java, largely bypassed the local rubber-based economy. However, Miyamoto (2006a, b; 2007) recorded an increase in landuse intensity and rate of forest clearing before the Trans-Sumatra Highway was operational, as local farmers may have anticipated the increased availability of labor that would make larger rubber areas profitable through sharetapping agreements.

There is not a single example in Jambi where the Indonesian Selective Logging system (Sist et al. 1998) aimed at allowing regrowth of the forest for a second round of logging after 30 years has worked. Throughout Jambi, the increased accessibility of the logged-over forest by the network of logging trails connecting to public roads, the presence of a labor force brought in for the logging operations and the policy vacuum at the end of a logging concession gave the appearance of a "free-forall" phase of illegal logging, land claims and conversion (Colfer 2005). Oil palm concessions were planned and licensed by the provincial government for virtually all logged-over forests, often including large tracts of smallholder managed (and "owned") rubber agroforest. The direct link between local government and Jakarta-based elites was severed in the 1997-1998 beginning of the "Reformasi" period, giving more authority to local elites and entrepreneurs.

In the 1990s, establishment of large-scale oil plantations protected palm was from competition from independent smallholders by restrictions on establishment of independent mills with excess processing capacity. While commercial logging activities sanctioned by government concessions stopped in 2000, loss of natural forest cover continued. Ekadinata and Vincent (2011) analyzed land cover change between 1973 and 2005 in Bungo district, an area of 4,550 km². During that period natural forest cover declined from more than 75% to 30%, while monoculture plantations of rubber and oil palm increased from 3% to over 40%; rubber agroforests decreased from 15% to 11%, but most of the rubber agroforests present in 1973 had been converted to monocultures in 2005, while new rubber agroforests emerged elsewhere in areas under natural forest in 1973. appears Rubber agroforest to be а predominantly transient type of land use with high likelihood of conversion. Difficult access to the remaining forested land added more pressure to rubber agroforest conversion into more intensive agricultural systems.

Consequences: Agroforests as last haven for lowland forest biodiversity in Jambi

With the intended and ongoing conversion of all "production forest" in the province of Jambi to fast-wood plantation for the pulp and paper industry, rubber agroforests have become a last haven for lowland forest biodiversity in the landscape, as protected areas in Sumatra mostly cover the hills and mountains or coastal peat swamp (Laumonier et al. 2010). Bungo district includes a portion of the Kerinci Seblat National Park (the largest park in Sumatra) at higher elevation and in the past provided ecological connectivity to the Bukit Dua Belas National Park (east of Bungo). The rubber agroforests that originally developed along the rivers in the beginning of the 20th century became an ecological corridor that connected to the lowland protected areas, especially when roads attracted the focus of development to other parts of the landscape. Current pressure on conversion, however, means that only a limited number of "stepping stones" are left, rather than continuous corridor. Riparian zone а connectivity between protected areas in the region through rubber agroforests (RAF) has never been recognized in conservation planning and did not get active policy support.

Initial transformation of forest to rubber agroforest resulted in a modest change in diversity and plant species composition, as active rejuvenation of forest species still took place (Lawrence 1996; Beukema and van Noordwijk 2004; Beukema et al. 2007; Tata et al. 2008b). The loss of forest cover significantly decreased species richness of vegetation in the (reproductive) tree stage. The structure of the seedling and sapling strata in forest and rubber agroforest, however, was not significantly different (Table 2). Selective culling of trees that stand in the way of rubber and have less value explains this pattern (Tata *et al.*⁹). The higher the intensity of RAF's management, the lower the species richness (Rasnovi⁸).

Rasnovi⁸ reported 405 tree species of sapling stage encountered both in forest and RAF, while 241 species were found in forest only and 284 in RAF only, virtually all belonging to the native flora and indicative of the challenge of exhaustive enumeration of the forest diversity. About 71% of the saplings encountered in RAF belong to long-range zoochorous species, whereas in forest 64% of saplings have this dispersal mode.

Table 2. Floral diversity in rubber agroforest in tree, sapling and seedling stages compared to secondary forest in Bungo district (Jambi, Indonesia; 8 replicates in Rantau Pandan and 8 in the Muara Kuamang/Kuamang Kuning area)

Stratum	Parameter	Secondary forest n=16	Rubber agroforest (RAF) n=16
Tree	Number of species	9.6	6.0 *
$(dbh \ge 10 cm)$	Number of individual tree	12.4	12.7 ns
	Density (N ha ⁻¹)	621.9	634.4 ns
	Shannon-Wiener index	4.5	2.6 **
Sapling	Number of species	11.2	10.6 ns
(dbh < 10 cm,	Number of individual tree	18.2	18.0 ns
height $> 2 \text{ m}$)	Density (N ha ⁻¹)	3650.0	3600 ns
	Shannon-Wiener index	4.3	4.2 *
Seedling	Number of species	15.4	15.7 ns
(height <2 m)	Number of individual tree	45.6	60.9 ns
	Shannon-Wiener index	4.3	4.0 **

Note: asterisk denote significant difference of RAF to forest at p=0.05, ** at p=0.01 based on t-test (for diversity index) and based on Dunnet test for other parameters; dbh = diameter at breast height (1.3 m); circular plot of 200 m² (for trees), with 50 m² subplots for saplings, 25 m² subplots for seedlings

Source: Tata et al. (2008b)

Autochory, i.e., large seeds with limited dispersal range, accounted for 14.9% and 4.6% of species in forest and RAF, respectively (Tata *et al.*⁹). Thus, RAF plays a role as refuge area of forest tree species for which the dominant mode of seed dispersal through birds and small mammals remains functional, but less so for the ecological group of trees with large seeds that tend to occur in later successional stages (Wunderle 1997); large seeds are ecologically functional in densely foliated forest patches where they allow saplings to reach a size that allows rapid response to gap (Chablis) formation. Among the trees that are allowed to reach reproductive stage in RAF, species with edible parts from a human perspective are positively selected, as are trees with use value as vegetable, spice, or medicinal use (Tata et al. 2008a); 64% of trees encountered in RAF had edible parts, compared to 29% of species encountered in the natural forest (Tata *et al.*⁹).

Diversity of the vegetation has a positive relationship with animal diversity, in particular birds and bats, which play important roles as dispersal agents, pollinators, and biological control agents. A recent study in North Sumatra showed that 14 out of 17 bird guilds found in forest comparator plots were also found in RAF^2 . The two commonest guild types of birds in both forest and RAF were insectivores and frugivores (fruit-eating); frugivore birds were more frequent in RAF than in forest (Fig., owing to a higher relative abundance of fruit trees in RAF.

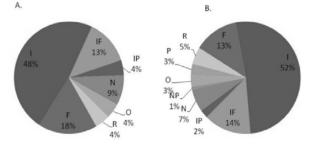


Figure 4. Composition of bird guild types in (A) rubber agroforest and (B) forest in North Sumatra. F=frugivores, I=insectivore, N=nectivore, NP=nocturnal predator, IF=insectivore-frugivore, P=piscivore, R=raptor, O=omnivore (source: 2)

Consequences: Local appreciation of (agro)forest diversity in Jambi

The main difference between forests and rubber agroforests, besides land-cover properties, is the tenurial system (de Foresta et al. 2000, Michon 2005). At the community level, forest is usually owned and managed communally while rubber in the rubber agroforests is considered to be private property. At the government level, forests are under control of forest authorities and only rubber agroforests that are located in agricultural zones are considered private property. Part of the current rubber agroforests are classified as production or watershed protection forest on the government maps, creating (potential) conflicts - but also opening space for negotiations such as the "village forest" in watershed protection forest that is managed as rubber agroforest with mutual consent (Akiefnawati et al. 2010). Within the local rules, rubber trees in rubber agroforests are privately owned, but products from other trees, such as durian (Durio zibethinus L.) or petai (Parkia speciosa Hassk.) and medicinal plants can be collected by any villager. Decisions to intensify rubber agroforests thus reduce access to such forest resources in the landscape, and involve a private gain but loss to the commons.

Some further insights into the role rubber agroforests play in provision of "forest services" was obtained as part of the Landscape Mosaics project (Pfund *et al.* 2008, 2011). Three villages in Bungo district were selected based on an intensification gradient (Fig. 5): (i) Lubuk Beringin village (forest edge/low intensification); (ii) Tebing Tinggi village

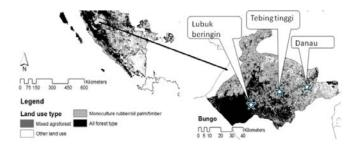


Figure 5. Location of the three focal villages of the Landscape Mosaics project in Bungo district

(intermediate intensification); and (iii) Danau village (most accessible, most intensified).

The perceived importance of the various forest (woody vegetation) types present in a gradient of three villages, spanning the local forestmargin to intensive use gradient (Fig. 6) across five countries (Laos, Indonesia, Madagascar, Tanzania and Cameroon; Pfund *et al.* 2011).




Figure 6. The relative share of 4 habitat types, in as far as present in a landscape, in the total importance value (pebble scoring result) assigned to 4 types of "nonfood goods" that can be obtained, mostly for home consumption and local use, in 3 focal villages of the Landscape Mosaics project in the Bungo benchmark and as average for 12 other villages in 4 other countries (Laos, Madagascar, Tanzania and Cameroon)

In the Jambi benchmark, the "forest margin" village Lubuk Beringin had three habitat types (Fig. 7), Tebing Tinggi had no natural forest left and in Danau all secondary forest had been converted to agroforest. Some of the other sites included a "forest plantation" category not present in Bungo. The perceived importance to local livelihoods was quantified using a pebble-scoring technique, allocating 100 tokens across the functions (Multidisciplinary Landscape Assessment method: Sheil and Liswanti 2006). The functions are here re-labeled as three types of "goods" (provisioning services": food, other items for local use and marketable goods), regulating and cultural services (Fig. 7).

Some of the other landscapes included an "other" category, the Bungo results did not. Figure 6 gives a breakdown of the "other goods" over four categories. The results show that "goods" are substantially more appreciated

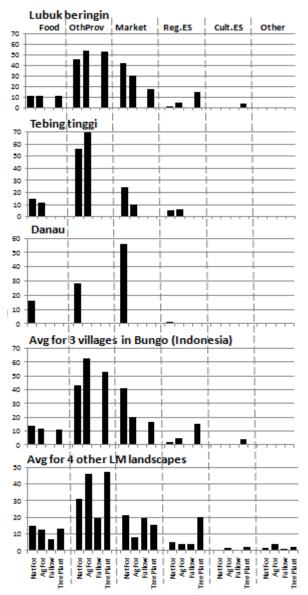


Figure 7. Relative importance of food-provisioning, other-good provisioning, marketable goods provisioning, regulating and cultural services across up to 4 woody vegetation types ("natural" forest, agroforest, secondary forest and forest plantation) in three focal villages of the Landscape Mosaics project in Bungo, in Bungo as an average and across 4 other benchmarks (Laos, Madagascar, Tanzania and Cameroon)

than "services," with the given interview technique, in all five Landscape Mosaics sites (and in all 15 villages involved). Regulating services (mostly referring to water) got some mention, cultural services received hardly any. Within the "provisioning services," the role of food is relatively small (<20%), again with the Bungo (Indonesia) results aligned with the other

country studies; the "other goods" four dominate (40-50%), and "marketable goods" (30-40%) are intermediate. The relative profiles of the various functions for each habitat type appear to vary more between the landscapes than they vary between habitats in a given place. For example, if firewood is important at all, any firewood is important irrespective of the nature of woody vegetation it comes from. Also. are at least as much appreciated as RAFs natural forests in a role as provider of nonmarketed non-food products. The three test villages in Bungo differed in their landscape composition, human population density, as well as market orientation. In Danau there was no natural forest or secondary forest left in the landscape at the time of the interview, so rubber agroforest had become the sole provider of "forest functions". Overall, however, this village is most focused on the marketable part of goods provisioning. Forest-based medicinal plants have been largely replaced by bought pharmaceuticals, leaving undomesticated fruits as a major reason that agroforests are appreciated locally (Lehébel-Péron et al. 2011; Therville et al. 2011).

Increasing market integration, assisted by a recent recovery of world market prices for rubber, has reduced the local relevance of diversity in semi-domesticated agroforest resources, and has led to generally positive local perceptions of the opportunity for change towards monoculture intensified rubber and oil palm plantations (Feintrenie et al. 2010; Feintrenie and Levang 2009, 2011). In some forest-edge villages, however, a positive reappreciation of the merits of rubber agroforests has taken place and resistance to change into oil is expressed (Villamor palm and van Noordwijk, 2011), partly in response to success in securing use rights in the "watershed protection forest" zone (Akiefnawati et al. 2010).

Case study in Xishuangbanna, China

Pattern and drivers of half a century of rubber plantation economy

Rightly or wrongly, shifting cultivation is often held to be the principal driving force for deforestation in tropical Asia. Resource managers in these countries invariably see shifting cultivation as a single, simple system of farming in which the forest or scrub is slashed and burned to make swiddens. As argued by Rambo⁷, however, swidden agriculture is a composite farming system with high agrobiodiversity and livelihood flexibility, with a system built around patchy, phased removal of trees but not of the forest (Alcorn 1990). Swidden-fallow landscapes stay within the internationally accepted forest definition as long as the fallows reach a tree height of 5 m and a crown cover of 30% before opened for a next cycle, and thus shifting cultivation is not a driver of deforestation until a late stage in intensification and shortening of fallow periods.

Land use in the Upper Mekong region has a direct ecological impact on lower Mekong locations. Economic development in the upper Mekong is not dependent on physical access via this river, and there is little direct reason to care about effects downstream, whether land use, climate change or engineering projects are seen as the primary cause of change in river flow (Xu and Thomas, 2010). Land-use change in the upper Mekong region has occurred where smallholder farmers switched from swidden agriculture to a plantation economy. While the number of hectares planted to these crops may still be relatively inconsequential, annual rates of change are significant. Recent research results suggest that most upland areas of Mekong will eventually see a major change in land-use with the conversion from swidden agriculture to commercial tree crop plantation (Ziegler et al. 2009). As a result, biodiversity, as measured by the number of species found in the landscape (Xu et al. 2009) and carbon stocks both aboveground and belowground are declining while watershed services deteriorate. In this context, the increase in rubber plantations received specific attention, as it alters the hydrologic system compared to native vegetation (Guardiola-Claramonte et al. 2010).

Bordering with Laos and Myanmar, Xishuangbanna Prefecture is located in the Upper Mekong, Yunnan Province of Southwest China. The prefecture covers only 0.2% of the land area of China, yet it contains 25% of all the plant species in the entire country (Cao and Zhang 1998); it also is a culturally diverse region. It is the home of many ethnic minority people including the valley-dwelling paddyfarming Dai people and upland shifting cultivators such as Hani (or Akha), Jinuo, Yao, Lahu and Bulang. The Dai are Hinayana Buddhists, but also worship nature in the form of "holy hills" and "temple yards". The Dai people have traditionally cultivated Senna siamea (Lam.) Irwin & Barneby (syn, Cassia siamea Lam.) for fuelwood for hundreds of vears. Each Dai family would have a small plot of S. siamea near the village. They have also traditionally practiced homegarden agroforestry (Pei 1991). The Hani (called Akha in Thailand) are animists and place a strong emphasis on worshiping their ancestors, as exemplified in their strictly protected cemetery forests. They practice a composite swiddening system that includes jungle tea gardens in the forest, intensively terraced paddies, livestock grazing and shifting cultivation in the uplands (Xu et al. 2009). Swiddens are called "taungva" by the Hani, which means "non-irrigated uplands" (compare Thai use of the term in Raintree and Warner 1986). Before 1949, Hani (or Akha), Lahu, and other upland ethnic groups paid taxes or tributes to the Prince in the Dai principality as well as exchanging forest products such as rattan, tea, and wildlife meat with lowland Dai people for betel nut (Areca catechu Linn.), metal, salt, etc. The lowland – upland networks also allowed lowland political centers to extend their governance over the uplands, and helped upland communities to access markets and information. Customary rules maintained a ring of forest surrounding the hamlet as well as at the foothills of mountains, which served as an ecological and political buffer between the lowlands and uplands. Land property relations within and across ethnic groups were diverse, flexible and overlapping, and certainly fuzzy from the perspective of private, exclusive property (Sturgeon 2004). These socially

constructed patterns of interdependence fostered a certain degree of autonomy and selfgovernance for indigenous people and allowed them to govern an ecologically diverse but integrated landscape for cultural and subsistence needs. The mosaic landscape is however considered by state and scientists as "unproductive", the practices of shifting cultivation rotational swidden-fallow or agroforestry are considered "backward" land use practices.

Between 1950 and 1985 forest cover in this region decreased dramatically from 63% to 34%. (Zhang and Cao 1995) Today forests remain primarily in nature reserves and State forests while previously forested lands have been largely converted into rubber plantations. Rubber was not introduced to Xishuangbanna until 1940, when a Chinese settler returning from Thailand planted it in trials. After the 1949 Revolution, the new government of China saw rubber as an important strategic resource. To ensure the availability of natural rubber for national defense and industrial construction in the face of an international embargo, the Decision on Cultivating Rubber Trees was passed in 1951. This decision moved to establish rubber plantations in the tropical regions of China as rapidly as possible. The State organized a feasibility mission for establishing rubber plantations in 1953. Both Xishuangbanna in southern Yunnan and Hainan Island were identified as potential sites for rubber plantation.

In 1955 the first State rubber farm was established by researchers, and staffed by Han Chinese from the inland province of Hunan and retired soldiers who formed the main labor force for the expansion of State farms. The first rubber planting by local farmers was in 1963, encouraged with technical support from State rubber farms – rubber spread quickly into most of the hilly areas of Xishuangbanna. The pace of rubber expansion has been particularly rapid since 1990s: the area under rubber increased from 87,226 ha in 1992 to 153,613ha in 2002 and 349,965ha in 2010, representing an increase of over 100% during the period from

2002 to 2010. Currently, rubber covers 18.3% of Xishuangbanna's landscape, and the expansion of its area continues (Xu and Grumbine¹³).

In line with the prevailing ideology in China, the State was keen to establish large-scale uniform rubber plantations in Xishuangbanna; monoculture rubber replaced large forest at foothills during 1960s and swidden-fallow mosaic landscapes in the uplands after 1990s. Rubber trees were either counted by the forest agency as forest cover or by the agricultural agency as agricultural production. Rubber plantation, as advanced productive forces, was considered as an approach to poverty alleviation, or replacement of shifting cultivation. In this way, local farmers converted large areas of fallow forests (secondary forests) into smallholder rubber farms. Thus, a second wave of rubber planting followed in the 1980s, in tandem with the continued development of rural industry. This planting resulted in a mixed landscape including composite swidden together with a number of different crops and different management practices; generally rubber replaced rice, or agroforestry systems included voung rubber intercropped with pineapple (Ananas comosus (L.) Merr.), upland rice or vegetables.

Consequences in China: Locally driven integration vs. State-driven segregation

While there is virtually no mixed agroforestry of rubber in Xishuangbanna, Chinese rubber production started with monoculture plantation operated at first by state industry and later followed by smallholders. Smallholders often manage rubber more intensively while the rubber price is high and less intensively while the price is low. By comparison with State rubber farms, they are also more flexible in term of size, land tenure and land use practices such as the ability to intercrop with other annual crops depending on market fluctuations (Xu 2006).

Since the 1950s, the government of China has implemented numerous -sometimes conflicting - policies affecting agriculture and forestlands. Spatial segregation is the key approach to developing such policies. The common practice of segregation is called "state simplifications" described by Scott (1998) for constructing a "legible landscape". In effect, this is an attempt by the State to transform the local people and even the landscape with some common quantifiable standards to enable, as Scott (1998) puts it, a synoptic view. Rubber was a perfect crop for productive plantations for several reasons: it served the State interest to build China into a socialist country; made China selfsufficient in a period of international embargo; transformed agricultural-based production to an industrial mode of production; and produced a "legible landscape" for the State (Xu 2006). At its most literal sense, this "legibility" was a physical expression of organizing nature - evenaged rubber trees are planted in evenly spaced straight rows and managed by paid State labor. Furthermore, these crops were not only important products in their own right, but since they required some level of industrial processing they furthered the State objective of creating and enhancing the role of a proletariat in rural industries.

The spatial segregation for large-field agriculture. monoculture plantations and demarcation of natural forest (often as nature reserve) agreed well with the socialist model of collective operations. In comparison to culturally diverse smallholder farmers, the uniform collective was perceived to be superior. Following this logic, collectivization became the strategy that would free peasants from the "peasant mentality," constraints of а characterized by individualism, ignorance, poverty, and vulnerability to natural disasters. Since the mid-1980s, the government has also been putting pressure on the upland minorities to stop swidden agriculture in favor of crops such as rubber (Xu et al. 2009).

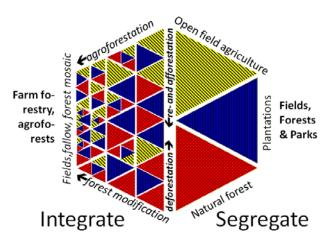
This combination of ideologies reconstructed natural landscapes all over China, including in Xishuangbanna. Shifting cultivators such as the

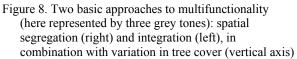
Lahu, the Hani and the Jinuo were thought to be more backward, representing a primitive mode of production. Based on this appraisal, ideologically driven planners concluded that State rubber farms needed to be staffed by people whom they saw as more "educated" and "advanced" peasants, that is, by Han Chinese farmers resettled to the border frontier of Xishuangbanna from inland China. Those "advanced" peasants were organized collectively, throughout rubber plantations to become state workers representative of "advanced" productive forces in the socialist model. This reflected a general trend towards managed, "legible" landscape. As a result of this transformation, segregated landscape with clear boundaries have replaced integrated landscape (Xu 2006). Referring back to the three system levels in Fig1B, the policy level C clearly dominates in the context of China.

Segregate-or-integrate theory

Both the Sumatra and Xishuangbanna case study are currently moving towards coarsergrained segregated landscape configurations in which there is little role for integrated that agroforests combine biodiversity conservation and profitability for farmers. Integration and segregation of functions in landscapes can be achieved in between the extremes of full allocation to a single function. Perpendicular to the single axis of deforestation/reforestation, we can compare complete segregation and complete integration of trees in a landscape as two extremes of a "spatial pattern" axis (Fig. 8). Agroforestation is associated with more integrated systems, while a coarse mosaic of "fields+forests" forms the alternative, at potentially the same total tree cover and associated properties such as carbon stock.

From a public policy perspective where multiple functions have value and a political platform in society, how can these options of more or less (natural) forest and more or less integration be rationalized? Formal analysis of intercropping experiments introduced by De Wit (1960) has





shown that "yield advantages" or "reduced land area equivalents" can only be expected for components that have a concave, rather than convex trade-off relationship. The biophysical, niche-differentiation aspects of convex relations have been well studied for productivity of annual and perennial components of temperate and tropical agroecosystems and agroforestry (Cannell et al. 1996; Vandermeer 1998; van Noordwijk et al. 2004a). Van Noordwijk et al. (1995b, 1997, 2004b), and van Noordwijk and Ong (1999) applied similar analysis to the combination of biodiversity conservation and agricultural productivity in landscapes. Convex tradeoff curves between "relative ecological functionality" "relative and agronomic functionality" lead to a potential efficiency advantage in "multifunctionality" solutions, while concave tradeoff curves imply that segregation and simplification will pay off (Fig. 9).

The Tinbergen (1952) rule that the number of policy objectives and number of policy instruments have to match follows from basic matrix algebra where the number of equations has to match the number of unknowns for a problem to be solvable. The "fully segregated" and "fully integrated" option are extremes of a wide range of partial integration solutions (Table 3). In the upper part of the table a highly reduced matrix objectives in such configuration is minimal, but

Synergies be- tween functions	P_{crop}	P_{tree}	Cstore	w <mark>W</mark> sh	B_{iod}	Land
Crop pro-			Conc	ave li	kelv	
duction					,	
Tree pro-				Nor	refer	enc
duction						
Carbon				Con	at like	
storage					×///	
Watershed					Te	
services						
Biodiversity						
Landscape						
beauty						

Figure 9. Tentative summary of hypotheses on the potential for synergy and competition between landscape functions, indicating pairs where low compatibility or competition is likely to lead to concave tradeoffs, and pairs where convex synergy curves can be expected; formal reviews of literature exist for only a few of the pairs

policy makers can rapidly switch land use allocations if objectives change in weight. In the lower half of the table all land use types potentially contribute to all objectives, and land use planning has to find a solution that satisfies the minimum requirements for each function and maximizes the aggregate benefit beyond this minimum condition. Under certain parameter conditions. а multifunctional approach as in the lower part of the table can achieve more overall functionality on the same land area; the table provides a formal criterion for such outcome. Configurations in the lower half of the table can be strongly interlinked, in which case all functions may be buffered but the flip side of this may be that the status quo is too resilient.

	Policy objective					
Land use category	A	В	С	D	Е	
	Resource	Economic	Centre-	Decentralized	Environmental	
	extraction	growth	based	welfare	integrity	
		-	welfare			
Segregated land						
use plan						
f(A)	Α	0	0	0	0	
f(B)	0	В	0	0	0	
f(C)	0	0	С	0	0	
f(D)	0	0	0	D	0	
f(E)	0	0	0	0	Ε	
Integrated land						
use plan						
1	f(1,a)	f(1,b)	f(1,c)	f(1,d)	f(1,e)	
2	f(2,a)	f(2,b)	f(2,c)	f(2,d)	f(2,e)	
3	f(3,a)	f(3,b)	f(3,c)	f(3,d)	f(3,e)	
4	f(4,a)	f(4,b)	f(4,c)	f(4,d)	f(4,e)	
5	f(5,a)	f(5,b)	f(5,c)	f(5,d)	f(5,e)	
Total	Σf(i,a)	$\Sigma f(i,b)$	$\Sigma f(i,c)$	$\Sigma f(i,d)$	$\Sigma f(i,e)$	
Equivalence	$\Sigma f(i,a) = A$	$\Sigma f(i,b) = B$	$\Sigma f(i,c) = C$	$\Sigma f(i,d) = D$	$\Sigma f(i,e) = E$	
requirement						
Multifunctionality						
advantage if there						
is asset of f(i) for						
which	$\Sigma f(i) < (f(A) + f(B) + f(C) + f(D) + f(E))$					

Table 3. Relationship between land use category and policy objectives under fully segregated (only diagonal cells are non-zero) and fully integrated (no cells are zero) extremes

Another way of analyzing the relevance of the shape of bi-function tradeoff curves (Fig. 10) is to consider the economic value that has to be assigned to the secondary function relative to the primary function before optimization can lead to a choice for a mixed system. For concave curves there is no such solution and optimality implies a choice between the two functions; for convex curves intermediate solutions exist for any non-zero value of the value ratio. Adding income value to landscapecarbon and/or biodiversity level stocks effectively means tilting the Y-axis of the biplot (Income = Flow + X*Stock) and may shift the point of maximum economic return to a higher carbon stock trajectory. Depending on the ratio between stock and derived income stream and the shape of the stock-flow tradeoff curve, reward systems for environmental services related to carbon or biodiversity stocks can be expected to shift farmer decisions only where convex tradeoff curves are involved.

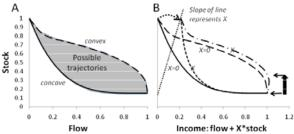


Figure 10A. Concave and convex shapes of tradeoff curves between flow (e.g. income) and stock (e.g. biodiversity or C-stock) of land use systems; B. total income based on the flows plus X times the stock, for concave and convex tradeoff curves; arrows indicate income maximizing solutions and the upward shift of stocks at income-maximizing land use choices

What incentives could keep complex agroforests in the landscape?

Two competing perspectives are: complex agroforests may have had their role in the past but have become obstacles to progress (Pfund *et al.* 2011), or they will remain an important part of the agricultural matrix and form a future paradigm for conservation (Vandermeer and Perfecto, 2007). Local appreciation for parts of forest biodiversity and the way it persists in complex rubber agroforests in Sumatra is noticeable, but not sufficient to keep rubber agroforests as an important component of the landscape. Concerns over the loss of integrated systems and their replacement by rubber monocultures are expressed in terms of both biodiversity loss and hydrological disturbance, with different groups of stakeholders concerned about the two issues.

Four approaches have been attempted to reverse the trends towards specialization and loss of ecosystem function "co-benefits":

- A. Support for "ecological intensification" ⁴ by attempts to introduce more productive rubber clones in an agroforest context (Williams *et al.* 2001; Joshi *et al.* 2002), high-value timber trees (Tata *et al.*¹⁰; Tata *et al.* 2010b) and semidomesticated local fruit trees. The smallholder timber option is technically and economically feasible, but still faces policy constraints in easing market access for legally produced timber
- B. Direct outcome-based payments for biodiversity conservation, although the initial responses of biodiversitv agencies conservation have been disappointing; they focus on the last remaining parts of natural forest, rather than agroforest landscapes (Kuncoro et al. 2006; Leimona et al. 2009); their attention may be more easily captured in landscapes that have rubber agroforests as well as orangutan populations (Tata et al. 2010c).
- C. External co-investment (Arifin, 2005b; Van Noordwijk and Leimona 2010) in maintenance of biodiversity-friendly modes of rubber production through forms of ecocertification and more direct farm-to-factory links for results of improved local rubber processing.
- D. Support for negotiations to develop "village forest" co-management contracts between villages and forest authorities, applicable in the watershed protection forest category on slopes (Akiefnawati *et al.* 2010).

Overall, the efforts to keep appreciable amounts of rubber agroforests in the landscape are "rowing against the tide" and the growth of local and external appreciation for the biodiversity value of these agroforests contain may well come too late to retain more than a small fraction, in the least accessible places. By the time the overall economic level and wage rate of Sumatra will have caught up with the current level in peninsular Malaysia, oil palm and rubber farms will have a lower return to labor than urban and service sector jobs and there may still be a small basis for recovery of diverse agroforests. In China the monoculture rubber may have lower opportunity for ecological recovery as it does not contain saplings or poles of natural forest species and seed dispersal agents may have disappeared.

In China, rubber is regarded as forest, and therefore included in State statistics as forest cover, which is supposed to be beneficial for health. Establishing watershed rubber plantations is considered to have a sound scientific basis, providing soil erosion control that is believed to be lacking in shifting cultivation - these supposed environmental benefits are a further source of legitimacy for rubber. The Chinese scientists working in Xishuangbanna have fallen into three camps since rubber plantations were introduced in 1955 (Edmonds 1994). There are those of the so-called "dark green" camp who advocate turning the tropical prefecture into a nature reserve. The opposite "dark red" view is that Xishuangbanna can be best utilized by turning the area into a tropical cash crop plantation base, particularly a rubber-tree-centered manmade agroecological community (Feng 1986). The third opinion or the "pale green" view is that there should be some sort of mix between conservation and development (Pei 1996). The scientific research in Xishuangbanna was influenced by the political ideology and policy discourse particularly in the 1950s as well as during the Cultural Revolution (Xu 2006).

Discussion: arguments for an "integrate" and "land sharing" approach to multifunctionality

We can now focus on the final question framed in the introduction: in reflection on the two case studies, can integration of agricultural productivity and biodiversity conservation functions in the longer term perspective be a valid alternative to a more segregated approach to environmental and productive land functions? Can it justify external support for maintaining complex rubber agroforests in the landscape?

The tradeoff curves between plot-level tree diversity and profitability of tree crop production systems used to be concave in Jambi (Murdiyarso et al. 2002), supporting the conclusion that "integration" is an efficient choice at societal scale, if a society cares about its biodiversity loss. Increases in tree crop productivity, however, may stretch a concave tradeoff curve into a more linear and ultimately convex shape, unless the total system productivity value is increased. Opportunities to derive more value from the "other trees" in diverse agroforests need to keep up with the increases in value of the primary tree cash crop. Active research support for "ecological intensification" may have been too little and too late to stem the tide, while the public policy support for biodiversity conservation have remained focused on the establishment of protected areas. rather than protecting biodiversity at large.

The biodiversity-rich agroforests of Sumatra developed as an ecologically more mature (Kphase) ecosystem, selected on the basis of laboruse rather than land-use efficiency in a historical phase of declining rubber prices. The glamour of the earlier rubber boom had gone, the area no longer attracted migrants, but rubber remained the best option for local communities given the way the rubber value chain had emerged within the economic geographical pattern. Intensification of rubber towards rubber monocultures was technically feasible, but not sufficiently attractive in a smallholder economy

with its high discount rates and aversion of financial risk, linked to the risk of failure of planted rubber clones to survive. Initially the introduction of oil palm in the landscape could smallholder only compete with rubber agroforestry where it received active government support in land use allocations. High world market prices of rubber as well as palm oil and availability of governmentsupported credit have, however, triggered a Ω/α phase of shifting away from complex agroforests towards monocultural tree plantations. With lower interest rates and increasing pressure on land, the economic incentives shifted, while the loss of biodiversity and associated local goods and services was not expressed in equivalent values. Intensification in the 1920s had replaced part of local staple food (rice) production by a market exchange, but the diverse agroforests still played a role as safety nets and as providers of other goods and services for which the trade-based substitutes were not yet sufficiently attractive. In the 1990s, the land use followed a pathway towards segregation, with pressure on the "integrated" agroforests increasing in parallel with more active protection of national parks and specialized conservation areas (Ekadinata and Vincent, 2011).

In of sustainagility, the terms initial preservation of a substantial share of the native tree flora in the sapling/pole stage of RAF gave farmers many options to acquire useful trees at little management cost. Only a small part of these early stages of domestication lead to organized on-farm production of semidomesticated trees; the potential remained largely unutilized, and is currently in a rapid phase of decline. One would hope that this loss occurs with Free and Prior Informed Consent (MacKay 2004) as is the current standard for all efforts to reverse the trend of ongoing losses of forests and trees from the landscape. In some villages efforts to reverse this trend have started, but this is a minority of cases in the overall landscape as yet.

Conclusion

In conclusion, the way rubber was integrated as a productive element in smallholder mosaic landscapes in Sumatra at the start of the 20th century is in stark contrast to the situation in China where rubber was introduced as a topdown state driven monoculture plantation. The political economy provided context for the ecological role, similar to the current debate on oil palm where consequences of a mode of production are attributed to the tree species, rather than to the way it is used. Rubber agroforests in Indonesia became an icon of environmental friendly integration, while in China the tree became associated with destruction of ecosystem services and reduction of biodiversity. While the situation in in Xishuangbanna (China) has triggered public debate and a rethinking of the monoculture model of intensification in a segregated approach, the Indonesian agroforests are giving way to monocultural tree crop plantations after almost a century. In both countries a mixed model of segregation (fully protected areas and areas of intensive agriculture) and integration (pursuing ecological intensification models in agroforest context) may be the best way to combine local livelihoods and downstream imperatives of conservation and service In both countries the current provision. incentive structure is insufficient to support the "integration" part of this mixed solution, with government programs biased towards specific models of intensification. It might help if the market would start to differentiate between "light green" natural rubber (as differentiated from synthetic rubber), grown in monocultural plantations, from "dark green" rubber that is produced in biodiversity-friendly production systems. In both countries the nature of the forest transition is influenced by government policies and current lack of market-based payment for ecosystem services or economic for incentive biodiversity conservation. Research efforts have so far focused on the monocultural systems, but there are many unexplored options for preserving forest resources in diversified agroforestry systems with species from the native flora that can

support concave tradeoff functions between profitability and biodiversity conservation. Without external attention and incentives, however, the route of least resistance leads to a planted monoculture, and agroforests as local history of tropical land use.

Acknowledgements

Thanks are due to Hubert de Foresta and Celia Harvey for comments on an earlier version of this manuscript.

Endnotes

- 0) The authors apologize to authors quoted in these endnotes that editorial policy of this book does not allow their work to be cited
- Arifin B (2005a) Supply-chain of natural rubber in Indonesia. Jurnal Manajemen dan Agribisnis 2: 1-16. <u>http://202.124.205.111/index.php/jmagr/article/view/3</u> <u>345</u> (last assessed 15 Jan 2012)
- 2) Ayat A (2011) Bird diversity in rubber plantation and its surroundings. In: H.L. Tata *et al.* ed Recognizing Biodiversity in Rubber Plantations. World Agroforestry Centre (ICRAF). Bogor, Indonesia p 53-71 <u>http://www.worldagroforestry.org/sea/publication?do</u>

<u>=view_pub_detail&pub_no=RP0277-11</u> (last assessed 15 Jan 2012)

- 3) Barry D, Campbell JY, Fahn J, Mallee H, Pradhan U (2003) Achieving significant impact at scale: Reflections on the challenge for global community forestry. Paper presented at the International Conference on Rural Livelihoods, Forests and Biodiversity 19-23 May 2003, Bonn, Germany. <u>http://www.cifor.org/publications/corporate/cdroms/bonn-proc/pdfs/papers/T7 FINAL Barry.pdf</u> (last assessed 15 Jan 2012)
- 4) Jackson LE, Pulleman MM, Brussaard L, Bawa KS, Brown G, Cardoso IM, De Ruiter P, García-Barrios L, Hollander AD, Lavelle P, Ouédraogo E, Pascual U, Setty S, Smukler SM, Tscharntke T, Van Noordwijk M . 2011(?). Agrobiodiversity and intensification of agriculture: insights from eight landscapes in several biomes. Manuscript under review for Global Environmental Change // will update in final print proof stage
- 5) Martini E, Akiefnawati R, Joshi L, Dewi A, Ekadinata A, Feintrenie L, van Noordwijk M (2010) Rubber agroforests and governance at the interface between conservation and livelihoods in Bungo district, Jambi province, Indonesia. World Agroforestry Centre (ICRAF), Bogor, Indonesia. 53p . http://www.worldagroforestry.org/sea/publication?do =view_pub_detail&pub_no=WP0137-11 (last assessed 15 Jan 2012)
- 6) Penot E (2001) Stratégies paysannes et évolution des savoirs: l'hévéaculture agro-forestière indonésienne-

Smallholders" strategies and recombining of knowledges: the case or rubber agroforests in Indonesia. PhD. Thesis. Université Montpellier I, Faculté des Sciences Economiques. Montpellier, France.

http://hal.inria.fr/docs/00/04/73/43/PDF/A_these7513. pdf (last assessed 15 Jan 2012)

- 7) Rambo A (1996) The composite Swiddening agroecosystem of the Tay ethnic minority of the northwestern mountains of Vietnam. Montane mainland southeast Asia in transition. Chiang Mai University, Chiang Mai, Thailand. pp 69-89
- Rasnovi S (2006) Regeneration ecology of trees in rubber agroforests. PhD Thesis Insitut Pertanian Bogor, Bogor, Indonesia
- 9) Tata HL, van Noordwijk M, Rasnovi S, Werger MAJ (2009) Forests as provider of tree diversity in rubber agroforest in lowland Sumatra. XIII World Forestry Congress, Buenos Aires, Argentina, 18 – 23 October 2009

http://www.cfm2009org/es/programapost/resumenes/u ploads/Forests_as_providers_FDpdf (last assessed 15 Jan 2012)

- 10) Tata HL, Wibawa G, Joshi L (2010)a Enrichment planting with Dipterocarpaceae species in rubber agroforests: manual. World Agroforestry Centre (ICRAF), Bogor, Indonesia. 23 p http://www.worldagroforestry.org/sea/publication?do =view_pub_detail&pub_no=MN0047-11 (last assessed 15 Jan 2012)
- 11) van Noordwijk M, Van Schaik CP, de Foresta H, Tomich TP (1995)b Segregate or integrate nature and agriculture for biodiversity conservation? Criteria for agroforests Paper presented on Biodiversity Forum, Jakarta 4-5 November 1995 <u>http://www.worldagroforestry.org/sea/publication?do</u> <u>=view_pub_detail&pub_no=PP0033-04</u> (last assessed 15 Jan 2012)
- 12)van Noordwijk M, Tomich TP, de Foresta H,Michon G (1997) To segregate - or to integrate: the question of balance between production and biodiversity conservation in complex agroforestry systems .Agroforestry Today 9: 6-9 <u>http://www.worldagroforestry.org/sea/publication?do</u> =view_pub_detail&pub_no=JA0119-04 (last assessed 15 Jan 2012)
- 13)Xu JC, Grumbine RE (2011) Tracking landscape transformation through the use of ecological and socioeconomic indicators in Xishuangbanna, Southwest China, Mekong Region. Manuscript under review // maybe updated in final proof stage

References

Ahrends A, Burgess ND, Milledge SAH, Bulling MT, Fisher B, Smart JCR, Clarke GP, Mhoro ME, Lewis SL (2010) Predictable waves of sequential forest degradation and biodiversity loss spreading from an African city. Proc Natl Acad Sci USA 107: 14556– 14561

- Akiefnawati R, Villamor G B, Zulfikar F, Budisetiawan I, Mulyoutami E, Ayat A, Van Noordwijk M (2010) Stewardship agreement to reduce emissions from deforestation and degradation (REDD): case study from Lubuk Beringin''s Hutan Desa, Jambi Province, Sumatra, Indonesia. Int Forest Rev 12: 349-360
- Alcorn J (1990) Indigenous agroforestry strategies meeting farmers' needs. In A. Anderson (ed.) Alternatives to Deforestation: Steps Toward Sustainable Use of the Amazon Rain Forest, pp. 141-151. Columbia University Press, New York.
- Angelsen A, Kaimowitz D (2001) Agricultural Technologies and Tropical Deforestation. CABI, Wallingford, UK.
- Arifin B (2005b) Institutional Perspectives of Lifescape Co-Management: lessons learned from RUPES sites in Sumatra, Indonesia. In D. Murdiyarso and H. Herawati Proceedings of workshop on Carbon Sequestration and Sustainable Livelihoods. 2005. p156-175. Center for International Forestry Research (CIFOR), Bogor, Indonesia.
- Beukema H and van Noordwijk M (2004) Terrestrial pteridophytes as indicators of quantifying off-site effects of land use change systems in the lowlands of Jambi. Agric Ecosyst Environ 104: 63-73.
- Beukema HJ, Danielsen F, Vincent G, Hardiwinoto S and Van Andel J (2007) Plant and bird diversity in rubber agroforests in the lowlands of Sumatra, Indonesia. AgrofSyst 70: 217-242.
- Cannell MGR, van Noordwijk M, Ong CK (1996) The central agroforestry hypothesis: the trees must acquire resources that the crop would not otherwise acquire. Agrof Syst 33: 1-5
- Cao M and Zhang J (1998) Tree species diversity of tropical forest vegetation in Xishuangbanna, SW China. Biodiv Conserv 6: 995-1006.
- Chapin SF, Kofinas G, Folke C (2009) Principles of Ecosystem Stewardship: Resilience-Based Natural Resource Management in a Changing World. Springer, Berlin, Germany
- Colfer CPJ (2005) The complex forest: communities, uncertainty, and adaptive collaborative management. Resources for the Future and Center for International Forestry Research, Washington, USA
- Cramb RC, Colfer CJ, Dressler W, Laungaramsri P, Trang Le Q, Mulyoutami E, Peluso NL and Wadley RL (2009) Swidden Transformations and Rural Livelihoods in Southeast Asia. Hum Ecol 37: 259-392
- de Foresta H, Kusworo A, Michon G, Djatmiko W (2000) Ketika kebun berupa hutan: agroforest khas Indonesia sebuah sumbangan masyarakat. World Agroforestry Centre (ICRAF), Bogor, Indonesia. 249 p. <u>http://www.worldagroforestry.org/sea/publication?do</u> <u>=view_pub_detail&pub_no=BK0055-04</u> (last assessed 15 Jan 2012)
- De Wit CT (1960) On competition. Versl Landbouwk Onderz Rijkslandb Proefstn 66, PUDOC, Wageningen, the Netherlands
- Dove MR (2000) The life-cycle of indigenous knowledge, and the case of natural rubber production. In

Indigenous Environmental Knowledge and its Transformations: Critical Anthropological Perspectives, eds. E.R. Parkes, P. Bicker, pp. 213-251. Harwood Academic Publishers, Amsterdam, The Netherlands.

- Edmonds RL (1994) Patterns of China's Lost Harmony: a survey of the country's environmental degradation and protection. Routledge, London,UK, and New York,USA
- Ekadinata A, Vincent G (2011) Rubber agroforests in a changing landscape: analysis of land use/cover trajectories in Bungo district, Indonesia. Forests, Trees and Livelihoods 20: 3–14
- FAO (2010) Forest Resource Assessment. FAO, Rome, Italy. <u>http://wwwfaoorg/forestry/fra/en/</u> (last assessed 15 Jan 2012)
- Feintrenie L and Levang P (2009) Sumatra"s Rubber agroforests: advent, rise and fall of a sustainable cropping system. Small Scale For 8: 323-335.
- Feintrenie L and Levang P (2011) Local voices call for economic development over forest conservation: trade-offs and policy in Bungo, Sumatra. Forests, Trees and Livelihoods, 20: 35-49.
- Feintrenie L, Chong WK and Levang P (2010) Why farmers prefer Oil palm? Lessons learnt from Bungo district, Indonesia. Small Scale For 9: 379-396.
- Feng YZ (1986) Ecological studies on an artificial rubbertea community. Intecol Bulletin 13: 93-95
- Fischer J, Brosi, B, Daily GC, Ehrlich PR, Goldman R, Goldstein J, Lindenmayer DB, Manning AD, Mooney HA, Pejchar L, Ranganathan J, Tallis H (2010) Should agricultural policies encourage land sparing or wildlife-friendly farming? Front Ecol Environ 6: 380– 385
- Folke C, Carpenter S, Walker B, Scheffer M, Elmqvist T, Gunderson L, and Holling CS (2004) Regime shifts, resilience and biodiversity in ecosystem management. Ann Rev Ecol Evol Syst 35: 557-581
- Gouyon A, de Foresta H, Levang P (1993) Does "jungle rubber" deserve its name? An analysis of rubber agroforestry systems in southeast Sumatra. Agrof Syst 22: 181–206
- Green RE, Cornell SJ, Scharlemann JPW, Balmford A (2005) Farming and the fate of wild nature. Science 307: 550–555
- Guardiola-Claramonte M, Troch PA, Ziegler AD, Giambelluca TW, Durcik M, Vogler JB, Nullet MA (2010). Hydrological effects of the expansion of rubber (*Hevea brasiliensis*) in a tropical catchment. Ecohydrology 3: 306-314.
- Hadi DP and Van Noordwijk M (2005) Agro-ecosystems, their population densities and land cover in Indonesia in the context of upland-lowland relationships. ICRAF, Bogor, Indonesia. <u>http://www.worldagroforestry.org/sea/publication?do</u> =view_pub_detail&pub_no=PP0172-06 (last assessed 15 Jan 2012)
- Jackson LE, van Noordwijk M, Bengtsson J, Foster W, Lipper L, Pulleman M, Said M, Snaddon J, Vodouhe R (2010) Biodiversity and agricultural sustainagility:

from assessment to adaptive management. Curr Opin Env Sust 2: 80–87

- Joshi L, Wibawa G, Beukema HJ, Williams SE, Van Noordwijk M (2003) Technological change and biodiversity in the rubber agroecosystem. In: Vandermeer JH, ed. Tropical Agroecosystems: New Directions for Research CRC Press, Boca Raton, Florida, USA. p 133-157
- Joshi L, van Noordwijk M, Sinclair FRL (2005) Bringing local knowledge in perspective: A case of sustainable technology development in jungle rubber agroforests in Jambi, Indonesia. In: Neef A, ed Participatory Approaches for Sustainable Land Use in Southeast Asia . White Lotus Press, Bangkok, Thailand. p 277-289
- Joshi L, Pasha R, Mulyoutami E and Beukema HJ. 2011. Rubber agroforestry and PES for preservation of biodiversity in Bungo district, Sumatra. In D. Ottaviani D and N.E. Scialabba (eds). Payments for ecosystem services and food security. FAO, Rome, Italy. p 114-135.
- Ketterings QM, van Noordwijk M and M Bigham J (2002) Soil phosphorus availability after slash-andburn fires of different intensities in rubber agroforests in Sumatra, Indonesia. Agric Ecosyst Environ 92: 37-48.
- Ketterings QM, Wibowo TT, van Noordwijk M and Penot E (1999) Farmers" perspectives on slash-and-burn as a land clearing method for small-scale rubber producers in Sepunggur, Jambi Province, Sumatra, Indonesia. For Ecol Manage 120: 157-169.
- Kumar P (ed) (2010) The economics of ecosystems and biodiversity series: ecological and economic foundations . Earthscan, London, UK
- Kuncoro SA, van Noordwijk M, Martini E, Saipothong P, Areskoug V, Ekadinata A, O'Connor T (2006) Rapid Agrobiodiversity Appraisal (RABA) in the context of environmental service rewards: protocols for data collection and case studies in rubber agroforest in Bungo district, Jambi, Indonesia and fragmented forest in north Thailand. Worldagroforestry Centre (ICRAF) Bogor, Indonesia. 106 pp
- Laumonier Y, Uryu Y, Stüwe M, Budiman A, Setiabudi B,Hadian O (2010) Eco-floristic sectors and deforestation threats in Sumatra: identifying new conservation area network priorities for ecosystembased land use planning. Biodiv Conserv 19: 1153– 1174
- Lawrence DC (1996) Trade-offs between rubber production and maintenance of diversity: the structure of rubber gardens in West Kalimantan, Indonesia. Agrof Syst 34: 83-100
- Lehébel-Péron A, Feintrenie L, Levang P (2011) Rubber agroforests" profitability, the importance of secondary products. Forests, Trees and Livelihoods 20: 69-84.
- Leimona B, Joshi L, Van Noordwijk M (2009) Can rewards for environmental services benefit the poor? Lessons from Asia. Int J Commons 3:82-107
- Locher-Scholten E (1994) Sumatraans sultanaat en koloniale staat: De relatie Djambi-Batavia (1830-

1907) en het Nederlandse imperialisme. KLTV Uitgeverij, Leiden, the Netherlands

- MacKay F (2004) Indigenous peoples' right to free, prior and informed consent and the world bank's extractive industries review. JSDLP 4: 43-62
- May RM (2001) Stability and complexity in model ecosystems. Princeton Landmarks in Biology. Princeton University Press, Princeton, USA
- McNerney J, Farmer JD, Redner S, Trancik JE (2011) Role of design complexity in technology improvement. Proc Natl Acad Sci USA 108: 9008-9013
- Meyfroidt P, Lambin EF (2009) Forest transition in Vietnam and displacement of deforestation abroad. Proc Natl Acad Sci USA 106: 16139–16144
- Meyfroidt P and Lambin EF (2011) Global forest transition: prospects for an end to deforestation. Ann Rev Env Resour 36:343–71
- Meyfroidt P, Rudel T K, Lambin EF (2010) Forest transitions, trade, and the global displacement of land use. Proc Natl Acad Sci USA 107: 20917-20922
- Michon G (2005) Domesticating Forests: How Farmers Manage Forest Resources. Institut de Recherche pour le Développement (IRD); Center for International Forestry Research (CIFOR); World Agroforestry Centre (ICRAF), Bogor, Indonesia.
- Michon G De Foresta H, Levang P, Verdeaux F (2007) Domestic forests: a new paradigm for integrating local communities' forestry into tropical forest science. Ecology and Society 12(2): 1. <u>http://www.ecologyandsociety.org/vol12/iss2/art1/</u> (last assessed 15 Jan 2012)
- Minang P A, van Noordwijk M, Meyfroidt P, Agus F, Dewi S (2010) Emissions Embodied in Trade (EET) and Land use in Tropical Forest Margins. ASB Policy Brief 17, ASB Partnership for the Tropical Forest Margins, Nairobi, Kenya. http://www.asb.cgiar.org/PDFwebdocs/PB17_final.pd f (last assessed 15 Jan 2012)
- Miyamoto M (2006)a Forest conversion to rubber around Sumatran villages in Indonesia: Comparing the impacts of road construction, transmigration projects and population. Forest Policy Econ 9:1–12
- Miyamoto M (2006)b The relationship between forest conversion and inequality of land ownership, and the factors responsible for increasing the inequality in Sumatran rubber villages. J Jap For Soc 88:79–86
- Miyamoto M (2007) Road construction and population effects on forest conversion in rubber villages in Sumatra, Indonesia. In: Dubé YC, Schmithüsen F, eds. Cross-sectoral policy developments in Forestry. Food and Agriculture Organisation, Rome, Italy. pp 140-146
- Murdiyarso D, Van Noordwijk M, Wasrin U R, Tomich TP, Gillison AN (2002) Environmental benefits and sustainable land-use options in the Jambi transect, Sumatra, Indonesia. J Veget Sci 13: 429-438
- Nelson E, Mendoza G, Regetz J, Polasky S, Tallis H, Cameron D, Chan KM, Daily GC, Goldstein J, Kareiva PM, Lonsdorf E, Naidoo R, Ricketts TH,

Shaw M (2009) Modeling multiple ecosystem services, biodiversity conservation, commodity production, and tradeoffs at landscape scales. Front Ecol Environ 7: 4–11

- Otsuka K, Suyanto, Sonobe T and Tomich TP (2000) Evolution of land tenure institutions and development of agroforestry: evidence from customary land areas of Sumatra. Agric Econ 25: 85–101.
- Pei SJ (1991) Managing for biological diversity conservation in temple yards and holy hills: The traditional practices of the Xishuangbanna Dai Community southwest China. In L.S. Hamilton ed Ethics, Religion and Biodiversity. White Horse Press, Cambridge, UK. pp. 118-132.
- Perfecto I, Vandermeer J, Wright A (2009) Nature's Matrix: Linking Agriculture, Conservation and Food Sovereignty. Earthscan, London, UK
- Pfund JL, Koponen P, O'Connor T, Boffa JM, van Noordwijk M, Sorg JP (2008) Biodiversity conservation and sustainable livelihoods in tropical forest landscapes. In: Lafortezza R, Chen J, Sanesi G, Crow ThR, eds. Patterns and Processes in Forest Landscapes: Multiple Use and Sustainable Management. Springer, Berlin,
- Pfund JL, Watts JD, Boissière M, Boucard A, Bullock RM, Ekadinata A, Dewi S, Feintrenie L, Levang P, Rantala S, Sheil D, Sunderland TCH, Urech ZL (2011) Understanding and integrating local perceptions of trees and forests into incentive for sustainable landscape management. Environ Manage 48: 334-349
- Phalan B, Balmford A, Green RE, Scharlemann JPW (2011) Minimizing the harm to biodiversity of producing more food globally. Food Policy 36: S62– S71
- Polasky S, Nelson E, Lonsdorf E, Fackler P, Starfield A (2005) Conserving species in a working landscape: land use with biological and economic objectives. Ecol Appl 15: 1387–1401
- Pretty JN, Noble AD, Bossio D, Dixon J, Hine RE, Penning de Vries FWT, Morison JIL (2006) Resource-conserving agriculture increases yields in developing countries. Environ Sci Technol 40:1114– 1119
- Raintree J. B. and Warner K (1986) Agroforestry pathways for the intensification of shifting cultivation. Agrof Syst 4, 39-54.
- Rodenburg J, Stein A, van Noordwijk M and Ketterings QM (2003) Spatial variability of soil pH and phosphorus in relation to soil run-off following slashand-burn land clearing in Sumatra, Indonesia. Soil Tillage Res 71: 1-14.
- Roshetko JM, Snelder DJ, Lasco RD, Van Noordwijk M (2008) Future Challenge: A Paradigm Shift in the Forestry Sector. In: Snelder DJ, Lasco RD, eds. Smallholder Tree Growing for Rural Development and Environmental Services: Lessons from Asia Advances in Agroforestry Volume 5. Springer, Berlin., p 451-483

- Rudel TK, Coomes OT, Moran E, Achard F, Angelsen A, Xu JC, Lambin E (2005) Forest transitions: towards a global understanding of land use change. Global Environ Change: Human Policy Dimensions 15:23–31
- Rudel TK, Schneider L, Uriarte M, Turner BL, DeFries R, Lawrence D, Geoghegan J, Hecht S, Ickowitz A, Lambin EF, Birkenholtz T, Baptista S, Grau R (2009) Agricultural intensification and changes in cultivated areas, 1970–2005. Proc Natl Acad Sci USA 106:20675–20680
- Salafsky, N (1994) Forest gardens in the Gunung Palung region of west Kalimantan, Indonesia. Agrof Syst, 28, 237-268
- Sanchez PA (1994) Alternatives to slash and burn: a pragmatic approach for mitigating tropical deforestation. In: Anderson JR, ed Agricultural technology: policy issues for the international community. CAB International, Wallingford, UK: p 451-479
- Santos-Martin F, Bertomeu M, van Noordwijk M, Navarro R (2011) Understanding forest transition in the Philippines: main farm-level factors influencing smallholder's capacity and intention to plant native timber trees. Small-scale Forestry DOI 101007/s11842-011-9166-y
- Scherr SJ, McNeely JA (2007) Farming with Nature. Island Press, Washington
- Schroth G, Da Fonseca GAB, Harvey CA, Gascon C, Lasconcelos HL, Izac AMN (2004) Agroforestry and Biodiversity Conservation in Tropical Landscapes. Island Press, Washington
- Scott, J C (1998) Seeing Like a State: How Certain Schemes to Improve the Human Condition Have Failed. Yale University Press, New Haven
- Sheil D, Liswanti N (2006) Scoring the importance of tropical forest landscapes with local people: patterns and insights. Environ Manage 38:126-136
- Sist P, Nolan T, Bertault JG and Dykstra D (1998) Harvesting intensity versus sustainability in Indonesia. For Ecol Manage 108: 251-260
- Steffan-Dewenter I, Kessler M, Barkmann J, Bos MM, Buchori D, Erasmi S, Faust H, Gerold G, Glenk K, Gradstein SR, Guhardja E, Harteveld M, Hertel D, Hohn P, Kappas M, Kohler S, Leuschner C, Maertens M, Marggraf R, Migge-Kleian S, Mogea J, Pitopang R, Schaefer M, Schwarze S, Sporn SG, Steingrebe A, Tjitrosoedirdjo SS, Tjitrosoemito S, Twele A, Weber R, Woltmann L, Zeller M, Tscharntke T (2007) Tradeoffs between income, biodiversity, and ecosystem functioning during tropical rainforest conversion and agroforestry intensification. Proc Natl Acad Sci USA 104: 4973-4978
- Stolle F, Chomitz KC, Lambin EL and Tomich TP (2003) Land use and vegetation fires in Jambi province, Sumatra, Indonesia. For Ecol Manage 179: 277-292.
- Sturgeon, JC (2004) Post-socialist property rights for Akha in China: What is at stake? Conservat Soc2 137-161

- Suyanto, Tomich TP, Otsuka K (2001) Land tenure and farm management efficiency: The case of smallholder rubber production in customary land areas of Sumatra. Agrof Syst 52: 145-160
- Swift MJ, Izac AMN, Van Noordwijk M (2004) Biodiversity and ecosystem services in agricultural landscapes: Are we asking the right questions? Agric Ecos Environ 104:113-134
- Tata HL, van Noordwijk M, Rasnovi S, Joshi L (2008)a Pengayaan jenis di wanatani karet. In: Adnan H, Yuliani L, Komarudin H, Lopulalan D, Siagian Y, Munggoro D, eds Belajar dari Bungo: Mengelola sumber daya alam di era desentralisasi. CIFOR, Bogor p 222-238
- Tata HL, van Noordwijk M, Werger M (2008)b Trees and regeneration in rubber agroforests and other forestderived vegetation in Jambi (Sumatra, Indonesia). Journal of Forestry Research 5: 1-20
- Tata HL, van Noordwijk M, Summerbell R, Werger MJA (2010)b Limited response to nursery-stage mycorrhiza inoculation of *Shorea* seedlings planted in rubber agroforest in Jambi, Indonesia. New Forests 39: 51–74
- Tata HL, van Noordwijk M, Mulyoutami E, Rahayu S, Widayati A,Mulia R (2010)c Human livelihoods, ecosystem services and the habitat of the Sumatran orangutan: rapid assessment in Batang Toru and Tripa. World Agroforestry Centre (ICRAF), Bogor, Indonesia
- Therville C, Feintrenie L, Levang P (2011) Farmers" perspectives about agroforests conversion to plantations in Sumatra. Lessons learnt from Bungo district (Jambi, Indonesia). Forests, Trees and Livelihoods, 20: 15-33.
- Tilman D, Cassman KG, Matson PA, Naylor R, Polasky S 2002 Agricultural sustainability and intensive production practices. Nature 418:671-677
- Tinbergen J (1952) Economic policy: principles and design. North-Holland Pub Co, Amsterdam
- Tomich TP, Van Noordwijk M, Budidarseno S, Gillison A, Kusumanto T, Murdiyarso D, Stolle F, Fagi AM (2001) Agricultural intensification, deforestation, and the environment: assessing tradeoffs in Sumatra, Indonesia. In: Lee DR, Barrett CB, eds. Tradeoffs or Synergies? Agricultural Intensification, Economic Development and the Environment Wallingford: CAB-International p 221-244van Noordwijk M, Tomich TP, Winahyu R, Murdiyarso D, Partoharjono S and Fagi AM (1995). Alternatives to Slash-and-Burn in Indonesia, Summary Report of Phase 1. ASB-Indonesia Report Number 4, World Agroforestry Centre (ICRAF), Bogor, Indonesia, 154 pp
- van Noordwijk M (2005) Participatory technology development in the context of integrated natural resource management. In: Neef A, (ed) Participatory Approaches for Sustainable Land Use in Southeast Asia. White Lotus Press, Bangkok. p 183-202
- van Noordwijk M, Budidarsono S (2008) Measuring intensity of land use in tropical forest agriculture mosaics with the ILUI index. pp 197 - 2004 in: Lebel L, Snidvongs A, Chen CTA, Daniel R, eds. Critical

States: Environmental Challenges to Development in Monsoon Southeast Asia Selangor. Strategic Information and Research Development Centre, Malaysia

- van Noordwijk M, Leimona B (2010) Principles for fairness and efficiency in enhancing environmental services in Asia: payments, compensation, or coinvestment? Ecology and Society 15:17
- van Noordwijk M, Ong CK (1999) Can the ecosystem mimic hypotheses be applied to farms in African savannahs? Agrofor Syst 45: 131-158
- van Noordwijk M, Tomich TP, Winahyu R, Murdiyarso D, Partoharjono S, Fagi AM, eds (1995)a Alternatives to Slash-and-Burn in Indonesia, Summary Report of Phase 1. Bogor, Indonesia: ASB-Indonesia Report Number 4, 154 p
- van Noordwijk M, Cadisch G,Ong CK, eds (2004)a Belowground Interactions in Tropical Agroecosystems. CAB International, Wallingford, UK,580 p
- van Noordwijk M, Cadisch G, Ong CK (2004)b
 Challenges for the next decade of research on belowground interactions in tropical agroecosystems: clientdriven solutions at landscape scale. In: van Noordwijk
 M, Cadisch G, Ong CK,eds. Belowground Interactions in Tropical Agroecosystems Wallingford, CAB International, UK, p 365-379
- van Noordwijk M, Roshetko JM, Murniati, Angeles MD, Suyanto, Fay C, Tomich TP (2008)a Farmer Tree Planting Barriers to Sustainable Forest Management. In: Snelder DJ, Lasco RD, eds. Smallholder Tree Growing for Rural Development and Environmental Services: Lessons from Asia Advances in Agroforestry Volume 5. Springer, Berlin, p 427-449
- van Noordwijk M, Mulyoutami E, Sakuntaladewi N, Agus F (2008)b Swiddens in transition: shifted perceptions on shifting cultivators in Indonesia.
 World Agroforestry Centre - ICRAF, Bogor, Indonesia. 48 p.
- van Noordwijk M, Mulyoutami E, Sakuntaladewi N, Agus F (2009) Mitigating climate change and transforming lives in forest margins: Lessons from swiddens in Indonesia. World Agroforestry Centre (ICRAF), Bogor, Indonesia
- Vandermeer J, Perfecto I (2007) The agricultural matrix and a future paradigm for conservation. Conserv Biol 21:274–277
- Vandermeer J, Van Noordwijk M, Ong C, Anderson J, Perfecto Y (1998 Global change and multi-species agroecosystems: concepts and issues. Agric Ecosyst Environ 67:1-22
- Verchot LV, Van Noordwijk M, Kandji S, Tomich TP, Ong CK, Albrecht A, Mackensen J, Bantilan C, Anupama KV, Palm CA (2007) Climate change: linking adaptation and mitigation through agroforestry. Mitig Adapt Strat Glob Change 12: 901-918
- Villamor GB and van Noordwijk M (2011) Social Role-Play Games Vs Individual Perceptions of Conservation and PES Agreements for Maintaining

Rubber Agroforests in Jambi (Sumatra), Indonesia. Ecology and Society 16: 1-20

- Vincent G, Joshi L, Susilawaty (2011)a. Is flexibility or productivity the key to persistence of rubber agroforests in Jambi province (Sumatra)? Forests, Trees and Livelihoods 20: 51-67
- Vincent G, Azhima F, Joshi L, John R. Healey J R, (2011)b Are permanent rubber agroforests an alternative to rotational rubber cultivation? An agroecological perspective. Forests, Trees and Livelihoods 20,:85-109
- Wibawa G, Hendratno S, Van Noordwijk M (2005) Permanent smallholder rubber agroforestry systems in Sumatra, Indonesia. In: Palm CA, Vosti SA, Sanchez PA, Ericksen PJ, Juo ASR ,eds. Slash and Burn: The Search for Alternatives. Columbia University Press, New York, USA, p: 222-232
- Williams SE, van Noordwijk M, Penot E, Healey J R, Sinclair F L, Wibawa G (2001) On-farm evaluation of the establishment of clonal rubber in multistrata agroforests in Jambi, Indonesia. Agrof Syst 53: 227-237
- Woltmann L, Zeller M, Tscharntke T (2007) Tradeoffs between income, biodiversity, and ecosystem functioning during tropical rainforest conversion and agroforestry intensification. Proc Natl Acad Sci USA 104: 4973–4978

- Wunderle J M (1997) The role of animal seed dispersal in accelerating native forest regeneration on degraded tropical lands. For Ecol and Manage 99: 223-235
- Xu JC (2006) The Political, Social and Ecological Transformation of a landscape: The case of rubber in Xishuangbanna, China. Mountain Research and Development, 26: 254-262
- Xu JC, Lebel L, Sturgeon J (2009) Functional links between biodiversity, livelihoods and culture in a Hani swidden landscape in Southwest China. Ecology and Society 14(2): 20 [online] URL: http://www.ecologyandsocietyorg/vol14/iss2/art20
- Xu J and Thomas D (2010) Climate change in the Montane Mainland Southeast Asia: reflections on water resources and livelihoods. In: Sajise PE, Ticsay MV and Saguiguit, Jr. GC,eds. Moving forward. Southeast Asian Perspectives on Climate Change and Biodiversity. Institute of Southeast Asian Studies, Singapore . p: 31-53
- Zhang J and Cao M (1995) Tropical forest vegetation of Xishuangbanna, SW China and its secondary changes, with special reference to some problems in local nature conservation. Biol Conser 73: 229-238
- Ziegler A, Fox J, Xu JC (2009) The rubber juggernaut. Science 324: 1024-1025