Local knowledge on the role of trees to enhance livelihoods and ecosystem services in Ho Ho Sub-watershed, north-central Viet Nam

Bac Viet Dam, Rachmat Mulia and Delia Catacutan



Local knowledge on the role of trees to enhance livelihoods and ecosystem services in Ho Ho sub-watershed, north-central Viet Nam

Bac Viet Dam, Rachmat Mulia and Delia Catacutan

Working paper no. 218



Correct Citation

Dam VB, Mulia R, Catacutan D. 2015. Local knowledge on the role of trees to enhance livelihoods and ecosystem services in Ho Ho sub-watershed, north-central Viet Nam. Working paper 218. Ha Noi, Viet Nam: World Agroforestry Centre (ICRAF) Southeast Asia Regional Program. DOI: http://dx.doi.org/10.5716/WP15729.PDF

Titles in the Working Paper Series aim to disseminate interim results on agroforestry research and practices and stimulate feedback from the scientific community. Other publication series from the World Agroforestry Centre include: agroforestry perspectives, technical manuals and occasional papers.

Published by the World Agroforestry Centre (ICRAF) Viet Nam Country Office No. 17A Nguyen Khang street, Trung Hoa ward, Cau Giay district Ha Noi, Viet Nam

Tel: +844 33783 4644/5 Fax: +844 33783 4644/5

Internet: www.worldagroforestry.org/regions/southeast asia/vietnam

© World Agroforestry Centre 2015 Working Paper no. 218

Disclaimer and copyright

The views expressed in this publication are those of the author(s) and not necessarily those of the World Agroforestry Centre. Articles appearing in this publication may be quoted or reproduced without charge, provided the source is acknowledged. All images remain the sole property of their source and may not be used for any purpose without written permission of the source.

About the authors

Bac Viet Dam is a researcher and the research manager of the Climate-smart, Tree-based, Co-investment in Adaptation and Mitigation in Asia project, co-funded by the International Fund for Agricultural Development and the CGIAR Research Program on Forests, Trees and Agroforestry and implemented by the World Agroforestry Centre in Viet Nam. He holds a Master of Science in Forest Resources Management and Social Forestry from the University of the Philippines, Los Baños and has wide experience in research and development activities in Viet Nam. His research includes reducing emissions from forest degradation and deforestation, payments for environmental services and climate-change adaptation.

Rachmat Mulia is a statistician and modeller. He has a PhD from Montpellier University, France and more than 10 years' experience in modelling tree and crop interactions in agroforestry systems and analysing trade-offs between environmental services, household incomes and food security during land-use changes. He is currently analysing data of smallholders' vulnerability and the role of trees in livelihoods and environmental services and modelling simulations of river flow in central Viet Nam.

Delia Catacutan is a senior social scientist at the World Agroforestry Centre in Viet Nam, with over 10 years' experience in policy and institutional research in integrated natural resource management. Dr Catacutan is also the Centre's Viet Nam program coordinator and the focal point for gender research and capacity building. She has extensive experience working in interdisciplinary research projects, including smallholders' incentives for providing ecosystem services, linking knowledge with action, institutional innovation, collective action and property rights, and technology adoption in Asia and Africa. She was a post-doctoral fellow at the Sustainability Science Program at Harvard University's Center for International Development. She holds a PhD in Natural and Rural Systems Management from the University of Queensland, Australia.

Abstract

Understanding how local people view and value the role of trees in enhancing livelihoods and environmental quality is the key to increasing resilience in agricultural landscapes through tree planting. In the Ho Ho sub-watershed, north-central Viet Nam, which is highly exposed to climate change and variability, we investigated local knowledge on the role of trees that involved people upstream and downstream in the sub-watershed. The respondents were requested to identify the different roles of tree-based and annual crop systems in their landscape to livelihood and the environment, and then to rank these roles to reveal the primary function of each landuse system. We found that local knowledge on the roles of each landuse type, both in upstream and downstream communes, was influenced by the household land holding size and the actual contribution to household income as well. This, for example, explains the higher appreciation of acacia than agarwood in terms of livelihood and environmental functions. In the sub-watershed, the average land holding size per household for acacia plantation was 1.3 ha, while agarwood trees were planted in homegardens with a delayed harvesting time (15 years after planting compared to 7 years for acacia). Different responsibilities in agricultural activities between males and females in the family, contributed to contrasting responses between the male and female groups on the role of tree-based and annual crop systems in household income. Men regarded annual crops as a more important source of income than trees, whereas women asserted the opposite. In the sampled households, financial management and private consumption provision were two tasks mostly handled by women, and this likely explains the gender sensitivity. We conclude that local people in the upstream and downstream communes of the sub-watershed recognised well the important roles of trees to livelihood and environmental quality, but in actual implementation, they always prioritised livelihood over environmental issues, especially in relation to tree planting on their own land. Environmental issues were only an option considered for unallocated areas such as protection forest, or for allocated lands not suitable for planting due to physical barriers such as high elevation or steep slopes.

Keywords: Environmental services, livelihood, local knowledge, role of trees, sub-watershed

Acknowledgements

The study was conducted under the Climate-Smart, Tree-Based, Co-Investment in Adaptation and Mitigation in Asia (Smart Tree-Invest) project, which is co-funded by the International Fund for Agriculture Development and the CGIAR Research Program on Forests, Trees and Agroforestry. Thanks are recorded particularly to our local partners in the districts of Huong Khe and Tuyen Hoa in Ha Tinh and Quang Binh provinces, respectively, for conducting the household survey and focus group discussions in the upstream and downstream communes of the Ho Ho sub-watershed.

Contents

Introduction	1
Materials and methods	2
Site descriptions	2
Sampling design	3
Distribution of tree-based systems in the landscape	3
Results	4
Local knowledge in upstream commune	4
Local knowledge in downstream commune	5
Landsat tree cover analysis in the landscape	6
Landcover distribution based on local knowledge	7
Discussion	8
Factors influencing local knowledge	8
Gender sensitivity in local knowledge	9
Barriers to planting tree species other than acacia	10
Conclusions	11
References	12
List of Figures	
Figure 1. Location of Ho Ho sub-watershed in north-central Viet Nam	2
Figure 2. Role of landuse systems in livelihood and environmental services based on local knowledge of female (a, b) and male (c, d) groups in the upstream commune	5
Figure 3 . Role of landuse systems to livelihood and environmental services based on local knowledge of female (a, b) and male groups (c, d) in the downstream commune	6
Figure 4. Landcover distribution and change in 1990, 2000, and 2014 in (a) upstream and (b) downstream communes, based on satellite images	7
Figure 5. Percentage area of landuse types in upstream and downstream communes based on local knowledge in 2005 (a, b) and 2014 (b, c)	8
List of Table	
Table 1 Task allocation between husbands and wives in Ho Ho sub-watershed	9

Introduction

Forest and tree-rich landscapes can be more effective in achieving food security and climate stability than unforested ones (Chavez-Tafur 2014). Recent study by Simelton et al. (2015) reveals that trees and agroforestry have been traditionally used by farmers to cope with various climate-related hazards in Viet Nam. Farmers have reported that annual crops were generally more sensitive to weather-related events than perennials. Hoang et al. (2014) concluded that trees (including agroforests) outside forests, can help buffer and enhance the resilience of both ecosystems and local livelihoods in agricultural landscapes to climate change and variability. The Food and Agriculture Organization (FAO) (2013) includes useful information on the important roles of forests, trees on farms and agroforestry systems to food security, nutrition, livelihoods, fuel, employment and cash income. Trees can provide most of the environmental services such as regulation of the micro- and macro-climate and soil improvement, as well as water and biodiversity conservation (van Noordwijk et al. 2014). Simelton et al. (2015) and Nguyen et al. (2013) found that tree-based systems are more adaptive to climate change and variability, and households with tree-based systems had a faster economic recovery after extreme weather events compared to those without.

The Ho Ho sub-watershed and its inhabitants in north-central Viet Nam experience a high degree of exposure and sensitivity to climate change and variability, with a low adaptive capacity especially in the upstream commune (Mulia et al. 2015). Landcover analysis revealed that the most dominant landcover in the sub-watershed in 2014 was poor natural forests (logged over forest) with 72 percent and 69 percent land coverage relative to the total sub-watershed area in the upstream and downstream communes, respectively. Among different ways of improving livelihood sectors to enhance local resilience to extreme weather events including from off-/non-farm sectors, they highlight the importance of enriching the landscape through tree planting. In the sub-watershed, no agroforestry was reported outside homegardens and locals were reluctant to plant trees amid annual crops (Mulia and Dam 2015). Only when the resources in the nearby forests become depleted, climate uncertainty prevents high quality and quantity annual crops, and there is ready access to subsidies and guidance from other stakeholders, do locals re-consider tree planting in homegardens and on sloping land to increase their livelihoods and resilience to climate change and variability (Doan et al. 2016). Tree planting amid annual crops, however, is still hampered by different constraints (Mulia and Dam 2015).

Understanding how local people view and value the role of trees with regard to livelihood and environment service functions in different landuse options, and how this relates to the actual landuse distribution and change in the study landscape, is crucial in efforts to enhance both the local and environmental resilience through tree planting and the development of sustainable landscape management schemes (Pfund et al. 2011). In Viet Nam, we are still lacking studies regarding local knowledge on the role of trees with respect to livelihood and the environment (for example, Simelton and Dam 2014). In this paper, we report on how local people in the Ho Ho sub-watershed central Viet Nam have identified the roles of different landuse types including tree-based and annual crop systems with regard to livelihood and environmental qualities. We compare the local responses in upstream and downstream communes of the sub-watershed, and between male and female farmer groups. The local knowledge is used to explain the land and tree cover distribution and change during the last decade

(2005-2014) in the sub-watershed. Since the upstream and downstream communes of the Ho Ho sub-watershed have different degrees of vulnerability (Mulia et al. 2015), we hypothesise that there will be a difference in the point of view and the way locals in the two communes value the role of trees in different landuse systems. Agricultural task allocation between males and females within the family also leads to a hypothesis that there is a gender sensitivity aspect in the local knowledge on the role of trees.

Materials and methods

Site descriptions

The Ho Ho sub-watershed (Fig. 1) is located between 105°42′16.49" E and 18° 5′25.41" N within the administrative boundaries of the Huong Khe district of Ha Tinh province and the Tuyen Hoa district of Quang Binh province, north-central Viet Nam. The 2014 population was 10 000 people (equivalent to 3500 households). The average population density was 41.5 people km⁻² in the upstream (Huong Lam and Huong Lien) commune and 30.2 people km⁻² in the downstream (Huong Hoa) commune. The hydrology in the sub-watershed largely depends on two main rivers namely Ngan Sau and Rao Boi that flow across the sub-watershed. A dense stream system and the high upstream elevation accelerate the surface flow, especially in the rainy season between August and October.

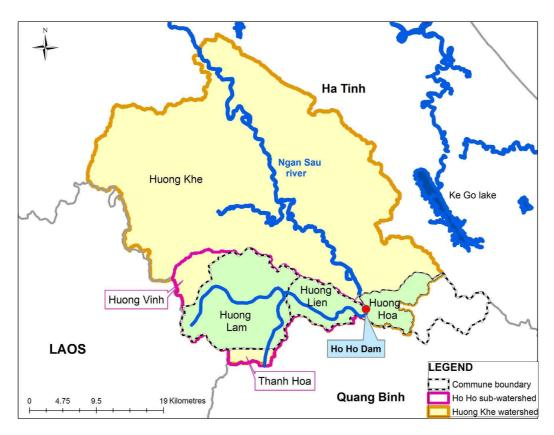


Figure 1. Location of Ho Ho sub-watershed in north-central Viet Nam

The sub-watershed is influenced by the tropical monsoon both in the summer and winter seasons. Summer generally occurs from April to August with low humidity. In particular, the area is largely affected by southwesterly winds in June and July. Winter occurs from November to March with the northeastern monsoon and rainfall. Based on the 1982-2011 weather data records for the Huong Khe district obtained from the Institute of Meteorology, Hydrology and Climate Change (IMHEN), the average temperature in the area was 25 °C with an average maximum and minimum temperature of 28.7 °C and 21.2 °C, respectively. The average annual rainfall is about 2500 mm. The rainy season takes place between August and September with an average total rainfall of 1425 mm, equivalent to 60 percent of the annual rainfall. January and February are the driest months with an average total monthly rainfall of only 96.6 mm. The topography of the sub-watershed is dominated by rivers and streams.

The study site includes two villages in Huong Lam (upstream commune) and three villages in Huong Hoa (downstream commune) in the Ho Ho sub-watershed. The village selection was preceded by consultations with the district and commune officials to cover spatial variation in water scarcity and the impact of weather-related extreme events such as flooding, drought, storms, cold spells and landslides. Since 2013, the Ho Ho hydropower plant located on the border between the middle and downstream communes has provided electric power and irrigation for the downstream commune. Plant construction commenced in 2004 to intercept water flow from the Ngan Sau River. The hydropower plant draws on 276 km² of the basin and features 2.35 km² of reservoir. The expected average annual flow is 19.6 m³ s⁻¹ with a full capacity of 38 million m³. The estimated average annual electricity output is 54 million kWh.

Sampling design

Local knowledge on the role of trees was captured through focus group discussions conducted in 2014 with a female-only and a male-only group in each of the upstream and downstream communes of the Ho Ho sub-watershed. Local knowledge is defined as "a collection of facts that relates to the entire system of concepts, beliefs and perceptions that people hold about the world around them. This includes the way people observe and measure their surroundings, how they solve problems and validate new information. It includes the processes whereby knowledge is generated, stored, applied and transmitted to others" (FAO, 2004). Each group consisted of nine people so that 18 female and 18 male respondents were selected from different villages in the communes and the groups were interviewed separately in the communal office to ensure independence between groups. In the group discussions, the farmers were asked to identify local landuse systems including tree-based and annual crops, the different roles of each landuse type to livelihood and the environment, and to make a pairwise ranking between landuse systems based on the Analytic Hierarchy Process (Saaty 1990).

Distribution of tree-based systems in the landscape

Spatial analysis of tree cover in the sub-watershed was carried out by combining the data from remote sensing (Landsat) in 1990, 2000 and 2014, and from the land use maps from the Ministry of Natural Resources and Environment. A detailed description and the steps of the map analysis are given in Nguyen et al. (2015).

Results

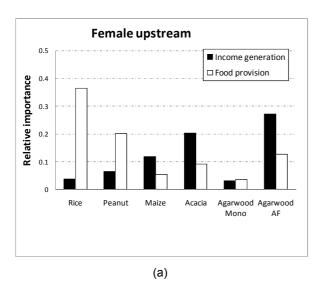
Local knowledge in upstream commune

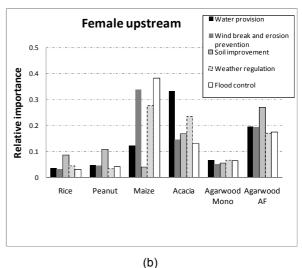
People upstream, both males and females, mentioned two roles of the landuse system for livelihood (Fig. 2a, c) and five for environmental services (Fig. 2b, d). For the food provision function, no differentiation was made between food for humans and livestock. In the female group, these roles were assessed for each of three systems of annual crop (rice, peanuts and maize), two tree monoculture systems (acacia and agarwood), and one mixed system (agroforestry system with agarwood and taro or cassava as understorey) (Fig. 2a, b). In the male group, annual crop systems consisted of green beans as well, with pamelo, acacia and agarwood as tree monoculture systems (Fig. 2c, d). The male group did not specify any mixed systems.

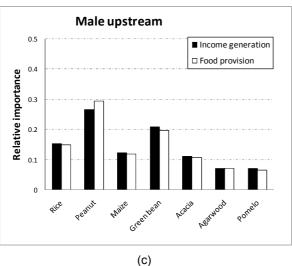
The female group valued acacia as a good source of income but not so agarwood (Fig. 2a). Agarwood trees were still young and not yet in the productive stage at the time of the interview. Acacia timber is generally harvested 7 years after planting whereas resin-type agarwood products need 15 years. The female group gave a higher appreciation to the agroforestry (AF) system with agarwood. This was most likely due to the good profit from the understorey (taro or cassava). The role of trees in food provision was much lower than that of annual crops, as expected.

The female group deemed annual crops as inferior in providing environmental services, except for maize (Fig. 2b). Maize occupied a larger area than the other two crops and its root biomass was returned to the soil as mulch. For trees, acacia was valued better than agarwood and this was likely related to the land holding area. The average land holding area per household (including both upstream and downstream) in 2014 was 0.1 ha for paddy, 0.13 ha for annual crop (generally maize), 0.15 ha for homegardens and 1.3 ha for acacia plantation. Most agarwood was planted in homegardens. The females appreciated mixed systems with agarwood more than agarwood monoculture (Fig. 2b).

In contrast to the female group, the male group considered annual crops as a more important source of income than trees (Fig. 2c). This might relate to task allocation between the males and females in the family (Table 1). In 82 percent of the 200 sampled households, selling activity was handled by women (a more detail description is provided in the discussion section below). The longer time until harvesting induced a low appreciation of agarwood as a source of income generation. This low appreciation was surprisingly given to pamelo as well. For environmental service functions, except for soil improvement, the male group clearly identified trees as having a better role than annual crops (Fig. 2d).







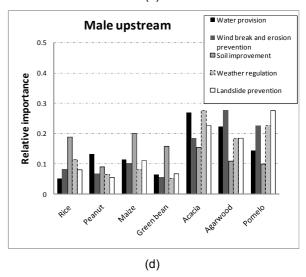


Figure 2. Role of landuse systems in livelihood and environmental services based on local knowledge of female (a, b) and male (c, d) groups in the upstream commune

Local knowledge in downstream commune

The female group downstream differentiated the food provision function between humans and livestock (Fig. 3a). However, they listed fewer environmental service functions than the male group. As for the upstream groups, the downstream female and male groups identified slightly different types of annual crop and tree-based systems, and only the female group identified the presence of mixed systems. Downstream, agarwood was usually combined with peanuts, maize or beans as an understorey crop.

The female group clearly valued tree-based systems higher than annual crops both for income generation and environmental service functions (Fig. 3a, b). Interestingly, unlike upstream, a high appreciation regarding income generation was also given to agroforestry systems with agarwood. Agarwood trees in the downstream commune were not planted earlier than upstream, which suggests that the female group probably had a better appreciation of this tree species based on potential economic benefit rather than its value for a current source of income. They knew that in the future, agarwood could provide a high income from the collected latex and wood products.

The female and male groups had different perceptions about the role of trees in income generation. As was the case upstream, the male group downstream perceived there was better income from annual crops than trees (Fig. 3c), whereas the female group saw it the other way round. From the environmental aspect, both groups generally considered trees to have better environmental services, with the exception of the soil improvement function (Fig. 3d).

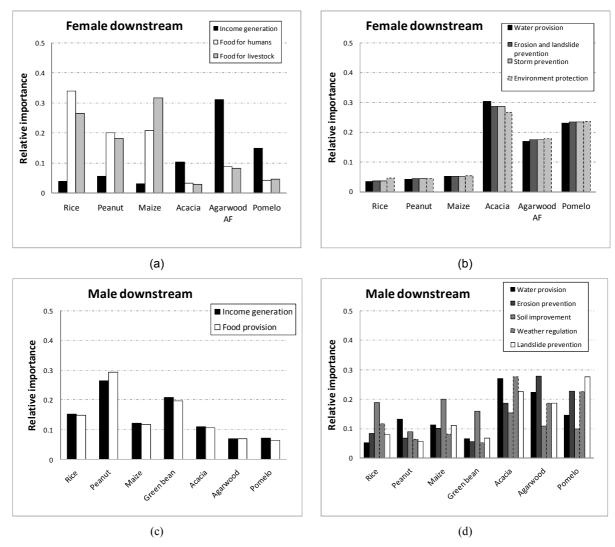


Figure 3. Role of landuse systems to livelihood and environmental services based on local knowledge of female (a, b) and male groups (c, d) in the downstream commune

Landsat tree cover analysis in the landscape

Based on the GIS analysis (Nguyen et al. 2015), undisturbed forest occupied about 15 percent of the total upstream landscape area in 1990 and 2000, and substantially decreased to 9 percent in 2014 (Fig. 4a). In contrast, pulp (acacia) plantation grew rapidly in the area to about 6 percent in 2014 from about 2.5 percent in 1990 and 2000. Other landuse types that substantially expanded in 2014 were annual crops (see Fig. 4 cropland category) and shifting cultivation.

No undisturbed forest existed downstream in 2014 (Fig. 4b). Pulp (acacia) plantation that was absent in 1990 and 2000, occupied about 8 percent of the landscape area in 2014. The area of shifting cultivation

and settlement substantially increased due to the growing population. This pattern of landuse change might indicate the gap between perception and action of local people related to tree planting and its benefits. Besides a strong awareness of the role of trees in providing environmental services, tree planting on land allocated to households will always prioritise tree species that provide more immediate and higher economic benefits rather than environmental benefits.

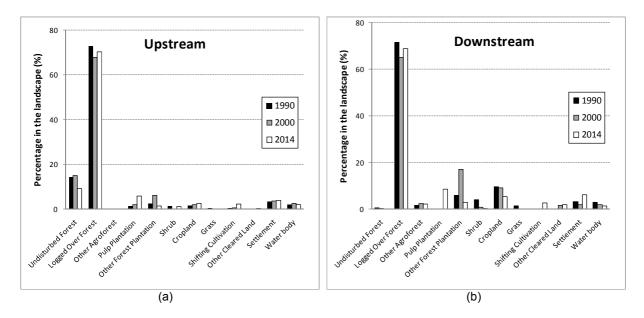


Figure 4. Landcover distribution and change in 1990, 2000, and 2014 in (a) upstream and (b) downstream communes, based on satellite images

Landcover distribution based on local knowledge

Based on local knowledge, the area of natural forest in the upstream commune was reported to have decreased dramatically between 2005 and 2014 (Fig. 5a, c). In contrast, planted forest (acacia plantation) occupied about 35 percent of the total landscape area in 2014, from nothing in 2005. This pattern also occurred in the downstream commune although not as dramatically as upstream (Fig. 5b, d). In the Landsat analysis, the natural forest category corresponds to undisturbed forest and logged over forest, while the planted forest corresponds to pulp plantation (Fig. 4a, b).

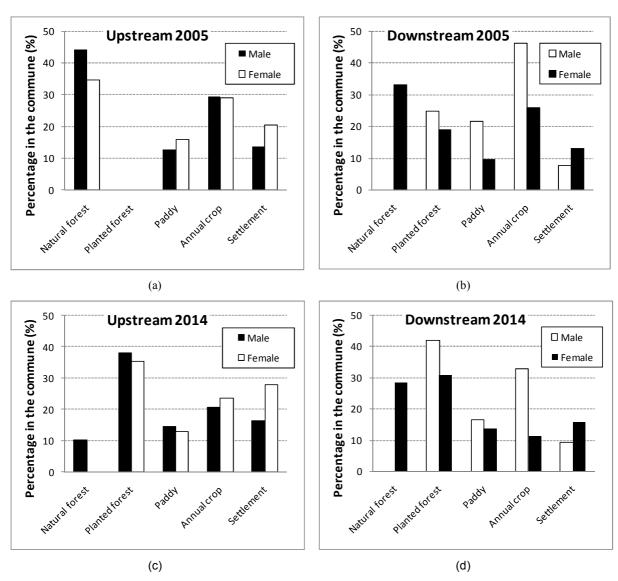


Figure 5. Percentage area of landuse types in upstream and downstream communes based on local knowledge in 2005 (a, b) and 2014 (c, d)

Discussion

Factors influencing local knowledge

The relative importance of each landuse system to livelihood and environmental services as reflected in local knowledge also depends on the area of the associated landuse system owned by the household, the total area of the associated landuse system in the communes and the actual contribution of the landuse system to household income. For example, local people upstream know that agarwood trees will generate good income 15 years after planting, but a low appreciation was given to this tree species because it did not contribute to current income. The agarwood trees in the communes were generally about 5 years old and still needed about 10 years before latex harvesting. Moreover, the average land holding area per household in 2014 was 1.3 ha for acacia while few agarwood trees were planted in homegardens. For another example, the female group upstream highly valued maize for its role in

providing environmental services such as wind breaks, erosion control, weather regulation and flooding control. This was most likely related to the large area of maize in the landscape (in the annual crop category in Fig. 5a, c) and the practice of mulching with any remaining maize biomass.

Gender sensitivity in local knowledge

Differences in local knowledge were observed between the female and male groups. Both groups considered that trees can provide better environmental services than annual crops but this was related to the livelihood aspect. Male groups appreciated annual crops more than trees in generating income whereas female groups thought the opposite, appreciating trees better than annual crops. This happened both upstream (Fig. 2a, c) and downstream (Fig. 3a, c).

The household survey that covered 100 households both upstream and downstream revealed that the husband and wife in the family have different tasks related to daily agricultural activities (Table 1). Financial management associated with buying or selling products was mostly handled by women. For example, in 73 percent of the 200 sampled households, the task of buying seeds for plantation was done by wives. The strong appreciation by the male group of the role of annual crops in generating income, might relate to the lack of the men's involvement in financial management within the family.

It is useful to investigate whether or not the task allocation as shown in Table 1 generally holds in other rural areas of Viet Nam. Such information can guide the interpretation of the results of survey or focus group discussion, or be used to design sampling for future interviews with farmers. Basically, for aspects like land preparation and tree pruning applications, it is better to ask the men. Women are more reliable in answering questions related to financial management; whereas issues related to planting and harvesting can be addressed to either men or women since in most households, this was a joint activity by men and women. Based on their study in northwest Viet Nam, Catacutan et al. (2014) also reported differences in the responses between men and women when evaluating the main function of forests. Women mentioned soil erosion prevention as the most important function of forests whereas men mentioned the forests acting as a water reservoir.

Table 1. Task allocation between husbands and wives in Ho Ho sub-watershed

Main actor (mentioned by % from 200 households)					
Task	Crop or tree?	Husband	Wife	Both	Others
Land preparation					
Ploughing for crop	Crop	63	9	24	4
Ploughing for trees	Tree	53	10	33	4
Seed preparation & Planting					
Buying seed	Crop/Tree	13	73	13	1
Buy fertilizer & pesticide	Crop	11	75	13	1
Planting/seeding	Crop/Tree	11	31	57	1
Plot management					
Fertilizing	Crop	8	66	26	1
Spraying pesticide	Crop	72	15	12	1

Main actor (mentioned by % from 200 households)					
Task	Crop or tree?	Husband	Wife	Both	Others
Taking water for irrigation	Crop	36	24	39	1
Pruning	Tree	47	14	39	1
Harvesting					
Harvesting	Crop/Tree	9	13	78	1
Post-harvest	Crop/Tree	7	15	52	27
Transporting harvested product	Crop/Tree	22	8	69	1
Selling					
Selling crop/food	Crop/Tree	5	82	11	2

Barriers to planting tree species other than acacia

The massive conversion of poor natural forest to acacia plantation has taken place in the sub-watershed since 2000 as part of the government afforestation program. A well-established market-value chain for acacia and its promotion as an N-fixing tree species to improve soil fertility, both accelerated the conversion. Seedlings were initially provided by the government and subsequently local people established their own nurseries. Local pulp industries can absorb acacia timber production in the communes. Pietrzak (2010) reported that in central Viet Nam, most rural upland villagers did not have secure land tenure, yet they grew acacia trees as part of a long-term livelihood strategy for a variety of benefits, apart from earning income.

Based on discussion with key informants (commune or village leaders), introducing other native tree species that can presumably provide better environmental service, such as better water retention, is hindered by a series of classic barriers such as difficulty in finding quality seedlings, lack of skill and knowledge in plot management, delayed harvesting time and the lack of markets for product selling. Basically, on their own land such as homegardens or allocated planted forest, local people prefer to plant trees that can grow to a useful product faster and offer a high profit such as fast-growing timber or fruit trees. Although the local people are aware of the important role of trees in providing environmental services, in the context of tree planting, land that mainly provides these functions is associated with unallocated land such as protected forest or to allocated land that has difficult topography which acts as a natural barrier for access. This in turn influences what can be cultivated, as most, if not all, of the farmers were profit-oriented and wanted a landuse that prioritised livelihood (income generation or food provision) over environmental issues.

Conclusions

From this study, we conclude:

- Local people recognise well the role of trees in livelihood and environmental service provision but
 tree planting on their own land will always prioritise economic rather than environmental issues.
 Tree planting with environmental services as the main purpose is considered to be feasible only on
 unallocated land such as protected forest or allocated land with natural barriers to access, for
 example due to difficult topography.
- Male and female groups have different responses to the role of trees in income generation. Task
 allocation within the family related to daily agricultural activities likely leads to the divergent
 perceptions.
- Massive conversion of poor natural forest into acacia plantation was supported by an established market-value chain. Any effort to introduce new tree species in the communes, presumably to provide enhanced environmental services, should be equally supported by good access to market.

References

- Catacutan D, McGaw E, Llanza MA (Eds). 2014. *In equal measure: a user guide to gender analysis in agroforestry*. Los Banos, the Philippines. 110 pp.
- Chavez-Tafur J and Zagt RJ (eds). 2014. *Towards productive landscapes*. Wageningen, the Netherlands. Tropenbos International, Wageningen, the Netherlands. 224 pp.
- Doan TL, Dam VB, Mulia R. 2016. Increasing farmers' resilience in Central Viet Nam through agroforestry. Agroforestry World Blog. World Agroforestry Centre, Bogor, Indonesia. http://blog.worldagroforestry.org/index.php/2016/01/11/increasing-farmers-resilience-in-central-viet-nam-th-rough-agroforestry/
- Food and Agriculture Oganization (FAO). 2004. What is local knowledge? Fact sheet as part of the Training Manual "Building on Gender, Agrobiodiversity and Local Knowledge". Rome, Italy.
- Food and Agriculture Organization (FAO). 2013. Forests and trees provide benefits for food security and nutrition what is your say? http://www.fao.org/fsnforum/forum/discussions/forests-for-FSN
- Hoang MH, van Noordwijk M, Fox J, Thomas D, Sinclair F, Catacutan D, Öborn I, Simons T. 2014. *Are trees buffering ecosystems and livelihoods in agricultural landscapes of the Lower Mekong Basin? Consequences for climate-change adaptation.* Working Paper No. 177. Bogor, Indonesia: World Agroforestry Centre (ICRAF) Southeast Asia Regional Program. DOI: 10.5716/WP14047.PDF
- Mulia R and Dam VB. 2015. Why are Vietnamese farmers not planting trees amid annual crops? Agroforestry World Blog. World Agroforestry Centre, Bogor, Indonesia. http://blog.worldagroforestry.org/index.php/2015/09/29/why-are-vietnamese-farmers-not-planting-trees-amid-annual-crops/.
- Mulia R, Dam VB, Catacutan D. 2015. *Vulnerability and adaptive capacity of smallholder farmers in Ho Ho Sub-watershed, north-central Viet Nam.* Working paper No. 217. Ha Noi, Viet Nam. World Agroforestry Centre Viet Nam (ICRAF), Southeast Asia Regional Program. 11 pp.
- Nguyen MP, Dam VB, Ngo DA. 2015. *Land-use/cover change in Ho Ho Sub-watershed, north-central Viet Nam.* Working paper No. 219. Ha Noi, Viet Nam. Word Agroforestry Centre (ICRAF), Southeast Asia Regional Program. 24 pp.
- Nguyen Q, Hoang MH, Öborn I, van Noordwijk M. 2013. *Multipurpose agroforestry as a climate change resiliency option for farmers: an example of local adaptation in Vietnam.* Climatic Change 117: 241–257. DOI 10.1007/s10584-012-0550-1
- van Noordwijk M, Bizard V, Wangpakapattanawong P, Tata HL, Villamor GB, and Leimona B. 2014. *Tree cover transitions and food security in Southeast Asia*. Global Food Security, 3(3–4): 200-208. doi: http://dx.doi.org/10.1016/j.gfs.2014.10.005
- Pfund JL, Watts JD, Boissière M, Boucard A, Bullock RM, Ekadinata A, Dewi S, Feintrenie L, Levang P, Rantala S, Sheil D, Sunderland T, Urech ZL. 2011. Understanding and integrating local perceptions of trees and forests into incentives for sustainable landscape management. Environmental Management, 48 (2), 334-349. doi:10.1007/s00267-011-9689-1.
- Pietrzak R. 2010. Forest-based livelihoods in central Vietnam: An examination of acacia commodity chain, a case from Thua Thien Hue, Vietnam. Theses and dissertations (comprehensive). Paper 963. Wilfrid Laurier University, Canada.
- Saaty TL. 1990. *How to make a decision: The analytic hierarchy process*. European Journal of Operational Research 48 (1): 9-26.
- Simelton E and Dam VB. 2014. Farmers in NE Viet Nam rank values of ecosystems from seven land uses. Ecosystem Services 9: 133–138.

Simelton E, Dam VB, Catacutan D. 2015. *Trees and agroforestry for coping with extreme weather events: experiences from northern and central Viet Nam.* Agroforest Syst. DOI 10.1007/s10457-015-9835-5.

WORKING PAPERS WITH DOIS

2005

- 1. Agroforestry in the drylands of eastern Africa: a call to action
- 2. Biodiversity conservation through agroforestry: managing tree species diversity within a network of community-based, nongovernmental, governmental and research organizations in western Kenya.
- 3. Invasion of *prosopis juliflora* and local livelihoods: Case study from the Lake Baringo area of Kenya
- 4. Leadership for change in farmers organizations: Training report: Ridar Hotel, Kampala, 29th March to 2nd April 2005.
- 5. Domestication des espèces agroforestières au Sahel : situation actuelle et perspectives
- 6. Relevé des données de biodiversité ligneuse: Manuel du projet biodiversité des parcs agroforestiers au Sahel
- 7. Improved land management in the Lake Victoria Basin: TransVic Project's draft report.
- 8. Livelihood capital, strategies and outcomes in the Taita hills of Kenya
- 9. Les espèces ligneuses et leurs usages: Les préférences des paysans dans le Cercle de Ségou, au Mali
- La biodiversité des espèces ligneuses: Diversité arborée et unités de gestion du terroir dans le Cercle de Ségou, au Mali

- 11. Bird diversity and land use on the slopes of Mt. Kilimanjaro and the adjacent plains, Tanzania
- 12. Water, women and local social organization in the Western Kenya Highlands
- 13. Highlights of ongoing research of the World Agroforestry Centre in Indonesia
- 14. Prospects of adoption of tree-based systems in a rural landscape and its likely impacts on carbon stocks and farmers' welfare: The FALLOW Model Application in Muara Sungkai, Lampung, Sumatra, in a 'Clean Development Mechanism' context
- 15. Equipping integrated natural resource managers for healthy Agroforestry landscapes.
- 17. Agro-biodiversity and CGIAR tree and forest science: approaches and examples from Sumatra.
- 18. Improving land management in eastern and southern Africa: A review of policies.
- 19. Farm and household economic study of Kecamatan Nanggung, Kabupaten Bogor, Indonesia: A socio-economic base line study of Agroforestry innovations and livelihood enhancement.
- 20. Lessons from eastern Africa's unsustainable charcoal business.
- 21. Evolution of RELMA's approaches to land management: Lessons from two decades of research and development in eastern and southern Africa
- 22. Participatory watershed management: Lessons from RELMA's work with farmers in eastern Africa.
- 23. Strengthening farmers' organizations: The experience of RELMA and ULAMP.
- 24. Promoting rainwater harvesting in eastern and southern Africa.
- 25. The role of livestock in integrated land management.
- 26. Status of carbon sequestration projects in Africa: Potential benefits and challenges to scaling up.
- 27. Social and Environmental Trade-Offs in Tree Species Selection: A Methodology for Identifying Niche Incompatibilities in Agroforestry [Appears as AHI Working Paper no. 9]
- 28. Managing tradeoffs in agroforestry: From conflict to collaboration in natural resource management. [Appears as AHI Working Paper no. 10]
- 29. Essai d'analyse de la prise en compte des systemes agroforestiers pa les legislations forestieres au Sahel: Cas du Burkina Faso, du Mali, du Niger et du Senegal.
- 30. Etat de la recherche agroforestière au Rwanda etude bibliographique, période 1987-2003

- 31. Science and technological innovations for improving soil fertility and management in Africa: A report for NEPAD's Science and Technology Forum.
- 32. Compensation and rewards for environmental services.
- 33. Latin American regional workshop report compensation.
- 34. Asia regional workshop on compensation ecosystem services.
- 35. Report of African regional workshop on compensation ecosystem services.
- 36. Exploring the inter-linkages among and between compensation and rewards for ecosystem services CRES and human well-being
- 37. Criteria and indicators for environmental service compensation and reward mechanisms: realistic, voluntary, conditional and pro-poor
- 38. The conditions for effective mechanisms of compensation and rewards for environmental services.
- 39. Organization and governance for fostering Pro-Poor Compensation for Environmental Services.
- 40. How important are different types of compensation and reward mechanisms shaping poverty and ecosystem services across Africa, Asia & Latin America over the Next two decades?
- 41. Risk mitigation in contract farming: The case of poultry, cotton, woodfuel and cereals in East Africa.
- 42. The RELMA savings and credit experiences: Sowing the seed of sustainability
- 43. Yatich J., Policy and institutional context for NRM in Kenya: Challenges and opportunities for Landcare.
- 44. Nina-Nina Adoung Nasional di So! Field test of rapid land tenure assessment (RATA) in the Batang Toru Watershed, North Sumatera.
- 45. Is Hutan Tanaman Rakyat a new paradigm in community based tree planting in Indonesia?
- 46. Socio-Economic aspects of brackish water aquaculture (*Tambak*) production in Nanggroe Aceh Darrusalam.
- 47. Farmer livelihoods in the humid forest and moist savannah zones of Cameroon.
- 48. Domestication, genre et vulnérabilité : Participation des femmes, des Jeunes et des catégories les plus pauvres à la domestication des arbres agroforestiers au Cameroun.
- 49. Land tenure and management in the districts around Mt Elgon: An assessment presented to the Mt Elgon ecosystem conservation programme.
- 50. The production and marketing of leaf meal from fodder shrubs in Tanga, Tanzania: A pro-poor enterprise for improving livestock productivity.
- 51. Buyers Perspective on Environmental Services (ES) and Commoditization as an approach to liberate ES markets in the Philippines.
- 52. Towards Towards community-driven conservation in southwest China: Reconciling state and local perceptions.
- 53. Biofuels in China: An Analysis of the Opportunities and Challenges of Jatropha curcas in Southwest China.
- 54. Jatropha curcas biodiesel production in Kenya: Economics and potential value chain development for smallholder farmers
- 55. Livelihoods and Forest Resources in Aceh and Nias for a Sustainable Forest Resource Management and Economic Progress
- 56. Agroforestry on the interface of Orangutan Conservation and Sustainable Livelihoods in Batang Toru, North Sumatra.
- 57. Assessing Hydrological Situation of Kapuas Hulu Basin, Kapuas Hulu Regency, West Kalimantan.

- 58. Assessing the Hydrological Situation of Talau Watershed, Belu Regency, East Nusa Tenggara.
- 59. Kajian Kondisi Hidrologis DAS Talau, Kabupaten Belu, Nusa Tenggara Timur.
- 60. Kajian Kondisi Hidrologis DAS Kapuas Hulu, Kabupaten Kapuas Hulu, Kalimantan Barat.
- 61. Lessons learned from community capacity building activities to support agroforest as sustainable economic alternatives in Batang Toru orang utan habitat conservation program (Martini, Endri et al.)
- 62. Mainstreaming Climate Change in the Philippines.
- 63. A Conjoint Analysis of Farmer Preferences for Community Forestry Contracts in the Sumber Jaya Watershed, Indonesia.
- 64. The highlands: a shared water tower in a changing climate and changing Asia
- 65. Eco-Certification: Can It Deliver Conservation and Development in the Tropics.
- 66. Designing ecological and biodiversity sampling strategies. Towards mainstreaming climate change in grassland management.
- 67. Towards mainstreaming climate change in grassland management policies and practices on the Tibetan Plateau
- 68. An Assessment of the Potential for Carbon Finance in Rangelands
- 69 ECA Trade-offs Among Ecosystem Services in the Lake Victoria Basin.
- 69. The last remnants of mega biodiversity in West Java and Banten: an in-depth exploration of RaTA (Rapid Land Tenure Assessment) in Mount Halimun-Salak National Park Indonesia
- 70. Le business plan d'une petite entreprise rurale de production et de commercialisation des plants des arbres locaux. Cas de quatre pépinières rurales au Cameroun.
- 71. Les unités de transformation des produits forestiers non ligneux alimentaires au Cameroun. Diagnostic technique et stratégie de développement Honoré Tabuna et Ingratia Kayitavu.
- 72. Les exportateurs camerounais de safou (Dacryodes edulis) sur le marché sous régional et international. Profil, fonctionnement et stratégies de développement.
- 73. Impact of the Southeast Asian Network for Agroforestry Education (SEANAFE) on agroforestry education capacity.
- 74. Setting landscape conservation targets and promoting them through compatible land use in the Philippines.
- 75. Review of methods for researching multistrata systems.
- 76. Study on economical viability of *Jatropha curcas* L. plantations in Northern Tanzania assessing farmers' prospects via cost-benefit analysis
- 77. Cooperation in Agroforestry between Ministry of Forestry of Indonesia and International Center for Research in Agroforestry
- 78. "China's bioenergy future. an analysis through the Lens if Yunnan Province
- 79. Land tenure and agricultural productivity in Africa: A comparative analysis of the economics literature and recent policy strategies and reforms
- 80. Boundary organizations, objects and agents: linking knowledge with action in Agroforestry watersheds
- 81. Reducing emissions from deforestation and forest degradation (REDD) in Indonesia: options and challenges for fair and efficient payment distribution mechanisms

- 82. Mainstreaming climate change into agricultural education: challenges and perspectives
- 83. Challenging conventional mindsets and disconnects in conservation: the emerging role of ecoagriculture in Kenya's landscape mosaics

- 84. Lesson learned RATA garut dan bengkunat: suatu upaya membedah kebijakan pelepasan kawasan hutan dan redistribusi tanah bekas kawasan hutan
- 85. The emergence of forest land redistribution in Indonesia
- 86. Commercial opportunities for fruit in Malawi
- 87. Status of fruit production processing and marketing in Malawi
- 88. Fraud in tree science
- 89. Trees on farm: analysis of global extent and geographical patterns of agroforestry
- 90. The springs of Nyando: water, social organization and livelihoods in Western Kenya
- 91. Building capacity toward region-wide curriculum and teaching materials development in agroforestry education in Southeast Asia
- 92. Overview of biomass energy technology in rural Yunnan (Chinese English abstract)
- 93. A pro-growth pathway for reducing net GHG emissions in China
- 94. Analysis of local livelihoods from past to present in the central Kalimantan Ex-Mega Rice Project area
- 95. Constraints and options to enhancing production of high quality feeds in dairy production in Kenya, Uganda and Rwanda

- 96. Agroforestry education in the Philippines: status report from the Southeast Asian Network for Agroforestry Education (SEANAFE)
- 97. Economic viability of Jatropha curcas L. plantations in Northern Tanzania- assessing farmers' prospects via cost-benefit analysis.
- 98. Hot spot of emission and confusion: land tenure insecurity, contested policies and competing claims in the central Kalimantan Ex-Mega Rice Project area
- 99. Agroforestry competences and human resources needs in the Philippines
- 100. CES/COS/CIS paradigms for compensation and rewards to enhance environmental Services
- 101. Case study approach to region-wide curriculum and teaching materials development in agroforestry education in Southeast Asia
- 102. Stewardship agreement to reduce emissions from deforestation and degradation (REDD): Lubuk Beringin's Hutan Desa as the first village forest in Indonesia
- 103. Landscape dynamics over time and space from ecological perspective
- 104. Komoditisasi atau koinvestasi jasa lingkungan: skema imbal jasa lingkungan program peduli sungai di DAS Way Besai, Lampung, Indonesia
- 105. Improving smallholders' rubber quality in Lubuk Beringin, Bungo district, Jambi province, Indonesia: an initial analysis of the financial and social benefits
- 106. Rapid Carbon Stock Appraisal (RACSA) in Kalahan, Nueva Vizcaya, Philippines
- 107. Tree domestication by ICRAF and partners in the Peruvian Amazon: lessons learned and future prospects in the domain of the Amazon Initiative eco-regional program
- 108. Memorias del Taller Nacional: "Iniciativas para Reducir la Deforestación en la region Andino Amazónica", 09 de Abril del 2010. Proyecto REALU Peru
- 109. Percepciones sobre la Equidad y Eficiencia en la cadena de valor de REDD en Perú –Reporte de Talleres en Ucayali, San Martín y Loreto, 2009. Proyecto REALU-Perú.
- 110. Reducción de emisiones de todos los Usos del Suelo. Reporte del Proyecto REALU Perú Fase 1
- 111. Programa Alternativas a la Tumba-y-Quema (ASB) en el Perú. Informe Resumen y Síntesis de la Fase II. 2da. versión revisada

- 112. Estudio de las cadenas de abastecimiento de germoplasma forestal en la amazonía Boliviana
- 113. Biodiesel in the Amazon
- 114. Estudio de mercado de semillas forestales en la amazonía Colombiana
- 115. Estudio de las cadenas de abastecimiento de germoplasma forestal en Ecuador http://dx.doi.org10.5716/WP10340.PDF
- 116. How can systems thinking, social capital and social network analysis help programs achieve impact at scale?
- 117. Energy policies, forests and local communities in the Ucayali Region, Peruvian Amazon
- 118. NTFPs as a Source of Livelihood Diversification for Local Communities in the Batang Toru Orangutan Conservation Program
- 119. Studi Biodiversitas: Apakah agroforestry mampu mengkonservasi keanekaragaman hayati di DAS Konto?
- 120. Estimasi Karbon Tersimpan di Lahan-lahan Pertanian di DAS Konto, Jawa Timur
- 121. Implementasi Kaji Cepat Hidrologi (RHA) di Hulu DAS Brantas, Jawa Timur. http://dx.doi.org/10.5716/WP10338.PDF
- 122. Kaji Cepat Hidrologi di Daerah Aliran Sungai Krueng Peusangan, NAD, Sumatra http://dx.doi.org/10.5716/WP10337.PDF
- 123. A Study of Rapid Hydrological Appraisal in the Krueng Peusangan Watershed, NAD, Sumatra. http://dx.doi.org/10.5716/WP10339.PDF

- 124. An Assessment of farm timber value chains in Mt Kenya area, Kenya
- 125. A Comparative financial analysis of current land use systems and implications for the adoption of improved agroforestry in the East Usambaras, Tanzania
- 126. Agricultural monitoring and evaluation systems
- 127. Challenges and opportunities for collaborative landscape governance in the East Usambara Mountains, Tanzania
- 128. Transforming Knowledge to Enhance Integrated Natural Resource Management Research, Development and Advocacy in the Highlands of Eastern Africa http://dx.doi.org/10.5716/WP11084.PDF
- 129. Carbon-forestry projects in the Philippines: potential and challenges The Mt Kitanglad Range forest-carbon development http://dx.doi.org10.5716/WP11054.PDF
- 130. Carbon forestry projects in the Philippines: potential and challenges. The Arakan Forest Corridor forest-carbon project. http://dx.doi.org10.5716/WP11055.PDF
- 131. Carbon-forestry projects in the Philippines: potential and challenges. The Laguna Lake Development Authority's forest-carbon development project. http://dx.doi.org/10.5716/WP11056.PDF
- 132. Carbon-forestry projects in the Philippines: potential and challenges. The Quirino forest-carbon development project in Sierra Madre Biodiversity Corridor http://dx.doi.org10.5716/WP11057.PDF
- 133. Carbon-forestry projects in the Philippines: potential and challenges. The Ikalahan Ancestral Domain forest-carbon development http://dx.doi.org10.5716/WP11058.PDF
- 134. The Importance of Local Traditional Institutions in the Management of Natural Resources in the Highlands of Eastern Africa. http://dx.doi.org/10.5716/WP11085.PDF
- 135. Socio-economic assessment of irrigation pilot projects in Rwanda. http://dx.doi.org/10.5716/WP11086.PDF
- 136. Performance of three rambutan varieties (*Nephelium lappaceum* L.) on various nursery media. http://dx.doi.org/10.5716/WP11232.PDF

- 137. Climate change adaptation and social protection in agroforestry systems: enhancing adaptive capacity and minimizing risk of drought in Zambia and Honduras http://dx.doi.org/10.5716/WP11269.PDF
- 138. Does value chain development contribute to rural poverty reduction? Evidence of asset building by smallholder coffee producers in Nicaragua http://dx.doi.org/10.5716/WP11271.PDF
- 139. Potential for biofuel feedstock in Kenya. http://dx.doi.org/10.5716/WP11272.PDF
- 140. Impact of fertilizer trees on maize production and food security in six districts of Malawi. http://dx.doi.org/10.5716/WP11281.PDF

- 141. Fortalecimiento de capacidades para la gestión del Santuario Nacional Pampa Hermosa: Construyendo las bases para un manejo adaptativo para el desarrollo local. Memorias del Proyecto. http://dx.doi.org/10.5716/WP12005.PDF
- 142. Understanding rural institutional strengthening: A cross-level policy and institutional framework for sustainable development in Kenya http://dx.doi.org/10.5716/WP12012.PDF
- 143. Climate change vulnerability of agroforestry http://dx.doi.org/10.5716/WP16722.PDF
- 144. Rapid assesment of the inner Niger delta of Mali http://dx.doi.org/10.5716/WP12021.PDF
- 145. Designing an incentive program to reduce on-farm deforestation the East Usambara Mountains, Tanzania http://dx.doi.org/10.5716/WP12048.PDF
- 146. Extent of adoption of conservation agriculture and agroforestry in Africa: the case of Tanzania, Kenya, Ghana, and Zambia http://dx.doi.org/10.5716/WP12049.PDF
- 147. Policy incentives for scaling up conservation agriculture with trees in Africa: the case of Tanzania, Kenya, Ghana and Zambia http://dx.doi.org/10.5716/WP12050.PDF
- 148. Commoditized or co-invested environmental services? Rewards for environmental services scheme: River Care program Way Besai watershed, Lampung, Indonesia. http://dx.doi.org/10.5716/WP12051.PDF
- 149. Assessment of the headwaters of the Blue Nile in Ethiopia. http://dx.doi.org/10.5716/WP12160.PDF
- 150. Assessment of the uThukela Watershed, Kwazaulu. http://dx.doi.org/10.5716/WP12161.PDF
- 151. Assessment of the Oum Zessar Watershed of Tunisia. http://dx.doi.org/10.5716/WP12162.PDF
- 152. Assessment of the Ruwenzori Mountains in Uganda. http://dx.doi.org/10.5716/WP12163.PDF
- 153. History of agroforestry research and development in Viet Nam. Analysis of research opportunities and gaps. http://dx.doi.org/10.5716/WP12052.PDF
- 154. REDD+ in Indonesia: a Historical Perspective. http://dx.doi.org/10.5716/WP12053.PDF
- 155. Agroforestry and Forestry in Sulawesi series: Livelihood strategies and land use system dynamics in South Sulawesi http://dx.doi.org/10.5716/WP12054.PDF
- 156. Agroforestry and Forestry in Sulawesi series: Livelihood strategies and land use system dynamics in Southeast Sulawesi. http://dx.doi.org/10.5716/WP12055.PDF
- 157. Agroforestry and Forestry in Sulawesi series: Profitability and land-use systems in South and Southeast Sulawesi. http://dx.doi.org/10.5716/WP12056.PDF
- 158. Agroforestry and Forestry in Sulawesi series: Gender, livelihoods and land in South and Southeast Sulawesi http://dx.doi.org/10.5716/WP12057.PDF
- 159. Agroforestry and Forestry in Sulawesi series: Agroforestry extension needs at the community level in AgFor project sites in South and Southeast Sulawesi, Indonesia. http://dx.doi.org/10.5716/WP12058.PDF

160. Agroforestry and Forestry in Sulawesi series: Rapid market appraisal of agricultural, plantation and forestry commodities in South and Southeast Sulawesi. http://dx.doi.org/10.5716/WP12059.PDF

2013

- 161. Diagnosis of farming systems in the Agroforestry for Livelihoods of Smallholder farmers in Northwestern Viet Nam project http://dx.doi.org/10.5716/WP13033.PDF
- 162. Ecosystem vulnerability to climate change: a literature review. http://dx.doi.org/10.5716/WP13034.PDF
- 163. Local capacity for implementing payments for environmental services schemes: lessons from the RUPES project in northeastern Viet Nam http://dx.doi.org/10.5716/WP13046.PDF
- 164. Seri Agroforestri dan Kehutanan di Sulawesi: Agroforestry dan Kehutanan di Sulawesi: Strategi mata pencaharian dan dinamika sistem penggunaan lahan di Sulawesi Selatan http://dx.doi.org/10.5716/WP13040.PDF
- 165. Seri Agroforestri dan Kehutanan di Sulawesi: Mata pencaharian dan dinamika sistem penggunaan lahan di Sulawesi Tenggara http://dx.doi.org/10.5716/WP13041.PDF
- 166. Seri Agroforestri dan Kehutanan di Sulawesi: Profitabilitas sistem penggunaan lahan di Sulawesi Selatan dan Sulawesi Tenggara http://dx.doi.org/10.5716/WP13042.PDF
- 167. Seri Agroforestri dan Kehutanan di Sulawesi: Gender, mata pencarian dan lahan di Sulawesi Selatan dan Sulawesi Tenggara http://dx.doi.org/10.5716/WP13043.PDF
- 168. Seri Agroforestri dan Kehutanan di Sulawesi: Kebutuhan penyuluhan agroforestri pada tingkat masyarakat di lokasi proyek AgFor di Sulawesi Selatan dan Tenggara, Indonesia. http://dx.doi.org/10.5716/WP13044.PDF
- 169. Seri Agroforestri dan Kehutanan di Sulawesi: Laporan hasil penilaian cepat untuk komoditas pertanian, perkebunan dan kehutanan di Sulawesi Selatan dan Tenggara http://dx.doi.org/10.5716/WP13045.PDF
- 170. Agroforestry, food and nutritional security http://dx.doi.org/10.5716/WP13054.PDF
- 171. Stakeholder Preferences over Rewards for Ecosystem Services: Implications for a REDD+ Benefit Distribution System in Viet Nam http://dx.doi.org/10.5716/WP13057.PDF
- 172. Payments for ecosystem services schemes: project-level insights on benefits for ecosystems and the rural poor http://dx.doi.org/10.5716/WP13001.PDF
- 173. Good practices for smallholder teak plantations: keys to success http://dx.doi.org/10.5716/WP13246.PDF
- 174. Market analysis of selected agroforestry products in the Vision for Change Project intervention Zone, Côte d'Ivoire http://dx.doi.org/10.5716/WP13249.PDF
- 175. Rattan futures in Katingan: why do smallholders abandon or keep their gardens in Indonesia's 'rattan district'? http://dx.doi.org/10.5716/WP13251.PDF
- 176. Management along a gradient: the case of Southeast Sulawesi's cacao production landscapes http://dx.doi.org/10.5716/WP13265.PDF

- 177. Are trees buffering ecosystems and livelihoods in agricultural landscapes of the Lower Mekong Basin? Consequences for climate-change adaptation. https://dx.doi.org/10.5716/WP14047.PDF
- 178. Agroforestry, livestock, fodder production and climate change adaptation and mitigation in East Africa: issues and options. http://dx.doi.org/10.5716/WP14050.PDF
- 179. Trees on farms: an update and reanalysis of agroforestry's global extent and socio-ecological characteristics. http://dx.doi.org/10.5716/WP14064.PDF

- 180. Beyond reforestation: an assessment of Vietnam's REDD+ readiness. http://dx.doi.org/10.5716/WP14097.PDF
- 181. Farmer-to-farmer extension in Kenya: the perspectives of organizations using the approach. http://dx.doi.org/10.5716/WP14380.PDF
- 182. Farmer-to-farmer extension in Cameroon: a survey of extension organizations. http://dx.doi.org/10.5716/WP14383.PDF
- 183. Farmer-to-farmer extension approach in Malawi: a survey of organizations: a survey of organizations http://dx.doi.org/10.5716/WP14391.PDF
- 184. Seri Agroforestri dan Kehutanan di Sulawesi: Kuantifikasi jasa lingkungan air dan karbon pola agroforestri pada hutan rakyat di wilayah sungai Jeneberang
- 185. Options for Climate-Smart Agriculture at Kaptumo Site in Kenyahttp://dx.doi.org/10.5716/WP14394.PDF

- 186. Agroforestry for Landscape Restoration and Livelihood Development in Central Asia http://dx.doi.org/10.5716/WP14143.PDF
- 187. "Projected Climate Change and Impact on Bioclimatic Conditions in the Central and South-Central Asia Region" http://dx.doi.org/10.5716/WP14144.PDF
- 188. Land Cover Changes, Forest Loss and Degradation in Kutai Barat, Indonesia. http://dx.doi.org/10.5716/WP14145.PDF
- 189. The Farmer-to-Farmer Extension Approach in Malawi: A Survey of Lead Farmers. http://dx.doi.org/10.5716/WP14152.PDF
- 190. Evaluating indicators of land degradation and targeting agroforestry interventions in smallholder farming systems in Ethiopia. http://dx.doi.org/10.5716/WP14252.PDF
- 191. Land health surveillance for identifying land constraints and targeting land management options in smallholder farming systems in Western Cameroon
- 192. Land health surveillance in four agroecologies in Malawi
- 193. Cocoa Land Health Surveillance: an evidence-based approach to sustainable management of cocoa landscapes in the Nawa region, South-West Côte d'Ivoire http://dx.doi.org/10.5716/WP14255.PDF
- 194. Situational analysis report: Xishuangbanna autonomous Dai Prefecture, Yunnan Province, China. http://dx.doi.org/10.5716/WP14255.PDF
- 195. Farmer-to-farmer extension: a survey of lead farmers in Cameroon. http://dx.doi.org/10.5716/WP15009.PDF
- 196. From transition fuel to viable energy source Improving sustainability in the sub-Saharan charcoal sector http://dx.doi.org/10.5716/WP15011.PDF
- 197. Mobilizing Hybrid Knowledge for More Effective Water Governance in the Asian Highlands http://dx.doi.org/10.5716/WP15012.PDF
- 198. Water Governance in the Asian Highlands http://dx.doi.org/10.5716/WP15013.PDF
- 199. Assessing the Effectiveness of the Volunteer Farmer Trainer Approach in Dissemination of Livestock Feed Technologies in Kenya vis-à-vis other Information Sources http://dx.doi.org/10.5716/WP15022.PDF
- 200. The rooted pedon in a dynamic multifunctional landscape: Soil science at the World Agroforestry Centre http://dx.doi.org/10.5716/WP15023.PDF
- 201. Characterising agro-ecological zones with local knowledge. Case study: Huong Khe district, Ha Tinh, Viet Nam http://dx.doi.org/10.5716/WP15050.PDF
- 202. Looking back to look ahead: Insight into the effectiveness and efficiency of selected advisory approaches in the dissemination of agricultural technologies indicative of Conservation Agriculture with Trees in Machakos County, Kenya. http://dx.doi.org/10.5716/WP15065.PDF

- 203. Pro-poor Biocarbon Projects in Eastern Africa Economic and Institutional Lessons. http://dx.doi.org/10.5716/WP15022.PDF
- 204. Projected climate change impacts on climatic suitability and geographical distribution of banana and coffee plantations in Nepal. http://dx.doi.org/10.5716/WP15294.PDF
- 205. Agroforestry and Forestry in Sulawesi series: Smallholders' coffee production and marketing in Indonesia. A case study of two villages in South Sulawesi Province. http://dx.doi.org/10.5716/WP15690.PDF
- 206. Mobile phone ownership and use of short message service by farmer trainers: a case study of Olkalou and Kaptumo in Kenya http://dx.doi.org/10.5716/WP15691.PDF
- 207. Associating multivariate climatic descriptors with cereal yields: a case study of Southern Burkina Faso http://dx.doi.org/10.5716/WP15273.PDF
- 208. Preferences and adoption of livestock feed practices among farmers in dairy management groups in Kenya http://dx.doi.org/10.5716/WP15675.PDF
- 209. Scaling up climate-smart agriculture: lessons learned from South Asia and pathways for success http://dx.doi.org/10.5716/WP15720.PDF
- 210. Agroforestry and Forestry in Sulawesi series: Local perceptions of forest ecosystem services and collaborative formulation of reward mechanisms in South and Southeast Sulawesi http://dx.doi.org/10.5716/WP15721.PDF
- 211. Potential and challenges in implementing the co-investment of ecosystem services scheme in Buol District, Indonesia. http://dx.doi.org/10.5716/WP15722.PDF
- 212. Tree diversity and its utilization by the local community in Buol District, Indonesia http://dx.doi.org/10.5716/WP15723.PDF
- Vulnerability of smallholder farmers and their preferences on farming practices in Buol District, Indonesia http://dx.doi.org/10.5716/WP15724.PDF
- 214. Dynamics of Land Use/Cover Change and Carbon Emission in Buol District, Indonesia http://dx.doi.org/10.5716/WP15725.PDF
- 215. Gender perspective in smallholder farming practices in Lantapan, Phillippines. http://dx.doi.org/10.5716/WP15726.PDF
- 216. Vulnerability of smallholder farmers in Lantapan, Bukidnon. http://dx.doi.org/10.5716/WP15727.PDF
- 217. Vulnerability and adaptive capacity of smallholders in Ho Ho sub-watershed, north-central Viet Nam http://dx.doi.org/10.5716/WP15728.PDF
- 218. Local knowledge on the role of trees to enhance livelihoods and ecosystem services in Ho Ho Sub-watershed, north-central Viet Nam http://dx.doi.org/10.5716/WP15729.PDF

The World Agroforestry Centre is an autonomous, non-profit research organization whose vision is a rural transformation in the developing world as smallholder households increase their use of trees in agricultural landscapes to improve food security, nutrition, income, health, shelter, social cohesion, energy resources and environmental sustainability. The Centre generates science-based knowledge about the diverse roles that trees play in agricultural landscapes, and uses its research to advance policies and practices, and their implementation that benefit the poor and the environment. It aims to ensure that all this is achieved by enhancing the quality of its science work, increasing operational efficiency, building and maintaining strong partnerships, accelerating the use and impact of its research, and promoting greater cohesion, interdependence and alignment within the organization.



United Nations Avenue, Gigiri • PO Box 30677 • Nairobi, 00100 • Kenya
Telephone: +254 20 7224000 or via USA +1 650 833 6645
Fax: +254 20 7224001 or via USA +1 650 833 6646
Email: worldagroforestry@cgiar.org • www.worldagroforestry.org

Southeast Asia Regional Program • Sindang Barang • Bogor 16680
PO Box 161 • Bogor 16001 • Indonesia
Telephone: +62 251 8625415 • Fax: +62 251 8625416
• Email: icraf-indonesia@cgiar.org
www.worldagroforestry.org/regions/southeast_asia
blog.worldagroforestry.org