Landuse/cover change in Ho Ho Sub-watershed, north-central Viet Nam

Mai Phuong Nguyen, Bac Viet Dam, Duc Anh Ngo and Rachmat Mulia



Landuse/cover change in Ho Ho Sub-watershed, north-central Viet Nam

Mai Phuong Nguyen, Bac Viet Dam, Duc Anh Ngo, Rachmat Mulia

Working paper no. 219



Correct Citation

Nguyen MP, Dam BV, Ngo DA, Mulia R. 2015. *Landuse/cover change in Ho Ho Sub-watershed, north-central Viet Nam*. Working paper 219. Ha Noi, Viet Nam: World Agroforestry Centre (ICRAF) Southeast Asia Regional Program. DOI: <u>http://dx.doi.org/10.5716/WP15730.PDF</u>

Titles in the Working Paper Series aim to disseminate interim results on agroforestry research and practices and stimulate feedback from the scientific community. Other publication series from the World Agroforestry Centre include: agroforestry perspectives, technical manuals and occasional papers.

Published by the World Agroforestry Centre (ICRAF) Viet Nam Country Office No. 17A Nguyen Khang street, Trung Hoa ward, Cau Giay district Ha Noi, Viet Nam

Tel: +844 33783 4644/5 Fax: +844 33783 4644/5 Internet: www.worldagroforestry.org/regions/southeast_asia/vietnam

© World Agroforestry Centre 2015 Working Paper no. 219

Disclaimer and copyright

The views expressed in this publication are those of the author(s) and not necessarily those of the World Agroforestry Centre. Articles appearing in this publication may be quoted or reproduced without charge, provided the source is acknowledged. All images remain the sole property of their source and may not be used for any purpose without written permission of the source.

About the authors

Nguyen Mai Phuong is a researcher with the World Agroforestry Centre Viet Nam. She is a specialist in geographic information systems (GIS) and remote sensing. She is a PhD candidate through collaboration between ICRAF and Bangor University, Wales. Phuong has a strong interest in trees, agriculture and the environment and wants to help famers improve their livelihoods. (Email contact: n.maiphuong@cgiar.org)

Bac Viet Dam is a researcher and research manager of the Smart-Tree Invest Project at the World Agroforestry Centre in Viet Nam. He holds a Master of Science in Forest Resources Management and Social Forestry from the University of the Philippines at Los Baños and has wide experience in research and development activities in Viet Nam. His research includes reducing emissions from forest degradation and deforestation, payments for environmental services and climate-change adaptation. (Email contact: d.vietbac@cgiar.org)

Ngo Duc Anh is a researcher at the Viet Nam National Satellite Center (VNSC) - Viet Nam Academy of Science and Technology (VAST). He is a specialist in mapping, remote sensing and GIS. He holds a master's degree from the Hanoi University of Science - Viet Nam National University. His research includes the application of remote sensing and GIS techniques in Viet Nam and promoting the use of remote sensing for natural resources assessment, environment monitoring, hazard mapping and forest mapping. (Email contact: ndanh84@gmail.com)

Rachmat Mulia is a statistician and modeller. He has a PhD degree from Montpellier University in France and has more than 10 years' experience in modelling tree-crop interaction in agroforestry systems and trade-off analysis on the impact of landuse change on environmental services, household income and food security. He is currently working on the data analysis of farmers' vulnerability and the role of trees in livelihoods and environmental services, and model simulations for river flow in central Viet Nam. (Email contact: r.mulia@cgiar.org)

Abstract

Landuse analysis and local knowledge can explain the intensity and drivers of landuse changes in a rural landscape. In the Huong Khe watershed north-central Viet Nam, during recent decades (1990-2014), this analysis identified a massive transformation of natural forests into farm-based plantations of rubber and acacia. Population growth also forced large areas of forest land to be allocated to local people for their livelihoods, and induced an increase in cultivated lands, such as shifting cultivation in uplands, and settlements. The Ho Ho sub-watershed is part of the Huong Khe watershed and a similar trend was observed there with the remarkable expansion of acacia forest plantations to supply the pulp industry. The conversion from logged over forest into acacia plantation occurred both in the upstream and downstream communes of the sub-watershed. Claims by local people for land to feed the growing population, over logging and the forest plantation expansion program were responsible for forest degradation and conversion. The local people foresaw that expansion of the acacia forest plantations would continue in the future driven by high economic as well as presumably environmental benefits such as landslide prevention and micro-climate regulation, along with a steady increase in the total population.

Keywords: Landuse change, local knowledge, spatial analysis, sub-watershed

Acknowledgements

The study was conducted under the Climate-Smart, Tree-Based, Co-Investment in Adaptation and Mitigation in Asia (Smart Tree-Invest) project, which is co-funded by the International Fund for Agriculture Development and the CGIAR Research Program on Forests, Trees and Agroforestry. Thanks are recorded particularly to the local partners in the districts of Huong Khe, Ha Tinh, Tuyen Hoa, and Quang Binh for conducting the household survey and focus group discussions in the upstream and downstream communes of the Ho Ho sub-watershed.

Content

I. Introduction	1
1.1 Study sites	1
1.2 Materials and methods	2
1.2.1 Image pre-processing	3
1.2.2 Image classification	
1.2.3 Map editing	5
1.2.4 Accuracy assessment	6
1.2.5 Landuse/cover change analysis	6
1.2.6 Drivers of landuse change based on local knowledge	7
2. Results	7
2.1 Landuse change in Huong Khe watershed	7
2. 2 Landcover changes in Ho Ho sub-watershed	8
2.2.1 Landcover transition in Ho Ho sub-watershed between 1990 and 2000	9
2.2.2 Landcover transition in Ho Ho sub-watershed between 2000 and 2014	9
2.3 Landcover distribution in upstream commune of Ho Ho sub-watershed	10
2.3.1 Landcover transition in upstream commune from 1990 to 2000	11
2.3.2 Landcover transition in upstream commune from 2000 to 2014	11
2.3.3 Drivers of landuse change in upstream according to local knowledge	12
2.4 Landcover distribution in downstream commune of Ho Ho sub-watershed	12
2.4.1 Landcover transition in downstream commune from 1990 to 2000	13
2.4.2 Landcover transition in downstream commune from 2000 to 2014	13
2.4.3 Drivers of landuse change in downstream according to local knowledge	14
3. Discussion	15
4. Conclusions	17
5. References	18

Lis of Figures

Figure 1. Location of Huong Khe watershed in Ha Tinh province and Ho Ho sub-watershed in Quang Binh province, north-central Viet Nam	2
Figure 2. Framework of landuse/cover change analysis based on Dewi and Ekadinata (2013)	3
Figure 3. Landsat image for Huong Khe watershed, north-central Viet Nam in (a) 1990, (b) 2000 and (c) 2014	3
Figure 4. Landuse/cover system hierarchy for image classification used to classify landcover types in Huong Khe watershed, north-central Viet Nam based on Dewi and Ekadinata (2013)	4
Figure 5 . Landsat image classification process that includes (a) Image segmentation and (b) Overlaid post-segmentation image on referenced landuse map	5

Figure 6. a) Landcover distribution and area in Huong Khe watershed in 1990, 2000, and 2014	
and b) Landcover map of Ho Ho sub-watershed in 2014	. 8

List of Tables

Table 1 . Final landcover classification to produce the landcover map of Huong Khe watershed, north-central Viet Nam 6
Table 2. Landcover distribution and areas in Ho Ho sub-watershed in 1990, 2000 and 2014
Table 3. Landcover transition in Ho Ho sub-watershed between 1990 and 2000
Table 4. Landcover transition in Ho Ho sub-watershed between 2000 and 2014
Table 5 . Landcover distribution and areas in the upstream commune of Ho Ho sub-watershed in 1990, 2000 and 2014
Table 6. Landcover transition in upstream commune of Ho Ho sub-watershed from 1990 to 2000 11
Table 7. Landcover transition in upstream commune of Ho Ho sub-watershed from 2000 to 2014 11
Table 8. Drivers of historical landuse changes (2000-2014) based on local knowledge in the upstream commune of Ho Ho sub-watershed 12
Table 9. Landcover distribution and areas in the downstream commune of Ho Ho sub-watershed in 1990, 2000 and 2014
Table 10. Landcover transition in downstream commune of Ho Ho sub-watershed from 1990 to 2000 13
Table 11. Landcover transition in downstream commune of Ho Ho sub-watershed from 2000 to 2014 14
Table 12. Drivers of historical landuse changes (2000-2014) based on local knowledge in the downstream commune of Ho Ho sub-watershed 14

I. Introduction

Study of the vulnerability and local knowledge on the role of trees in livelihoods and the environment requires analysis of the drivers of landuse change and distribution (Hoang et al. 2014, Nguyen et al. 2013, Pfund et al. 2011). The landuse mosaic in the landscape determines the degree of exposure, sensitivity and adaptive capacity of the landscape and its inhabitants, and reflects the local view and value of the role of tree planting in livelihoods and environmental service functions. Analysis of the drivers of landuse change will explain any gap found between local knowledge on landuse functions and action that leads to actual landuse distribution in the landscape. In this paper, we present landuse/cover distribution and change in the Huong Khe watershed during the last few decades, using 1990, 2000 and 2014 as a representative sample. Huong Khe is a watershed in north-central Viet Nam and includes the Ho Ho sub-watershed where the studies of vulnerability (Mulia et al., 2015) and local knowledge on the role of trees (Dam et al., 2015) were carried out.

1.1 Study sites

Huong Khe is a mountainous district in Ha Tinh province, north-central Viet Nam. It stretches from 17°58' to 18°23' N and from 105°27' to 105°56' E. The district experiences the tropical monsoon in two seasons: i) the hot season from April to August with dry and hot weather and in particular, the district is severely affected by southwest winds in June and July; ii) the cold season starts in November and ends in March with the northeast monsoon and rain. Based on the 1982-2011 weather data records for Huong Khe district obtained from the Institute of Meteorology, Hydrology and Climate change (IMHEN), the average temperature in the area was 25 °C with an average maximum and minimum of 28.7 °C and 21.2 °C, respectively. The average annual rainfall was about 2500 mm. The rainy season takes place between August and September, with the average total rainfall being 1425 mm or equivalent to 60 percent of the annual rainfall. January and February are the driest months, with an average total monthly rainfall of only 96.6 mm. The topography of the sub-watershed is dominated by rivers and streams.

The Ho Ho sub-watershed (Fig. 1) is part of the Huong Khe watershed which stretches across Huong Khe district in Ha Tinh province and across Tuyen Hoa district in Quang Binh province. The sub-watershed covers an area of 26073 ha, and is mostly situated within the Huong Khe district with its final tributary in Tuyen Hoa district. Tuyen Hoa is a mountainous district in north-central Viet Nam, Quang Binh province. It consists of 115000 ha, accounting for 14.27 percent of the total area in the province. The Ho Ho sub-watershed covers nearly half of the Huong Hoa (downstream) commune in Tuyen Hoa district. The topography of the Ho Ho sub-watershed is mainly intersected with rivers and streams and has hilly areas, with cultivated land in the northwest part. The main river is the Ngan Sau River that flows across the sub-watershed with a length of more than 10 km to the Ho Ho dam as the final tributary. The dam is used to generate hydroelectricity and to supply irrigation to the downstream commune.

The total population of the sub-watershed in 2014 was about 10000 people (equivalent to 3500 households). The average population density was 41.5 people km⁻² in the upstream (Huong Lam and Huong Lien) commune and 30.2 people km⁻² in the downstream (Huong Hoa) commune. Of the total

population, 62.5 percent live in the upstream commune and the remainder are in the downstream commune. The people in the sub-watershed depend on agriculture as their main source of livelihood. The dominant crops are peanuts, paddy rice, maize, sweet potatoes, green beans and cassava. Livestock include pigs, cows, buffaloes and chickens. Farmers usually have fruit trees in home gardens and timber trees such as *Acacia spp., Aquilaria crassna* and *Dalbegia tonkinensis* in small woodlots. Some farmers also earn income from non-farm jobs as construction labourers and public and private employees for example (Dam et al. 2015).

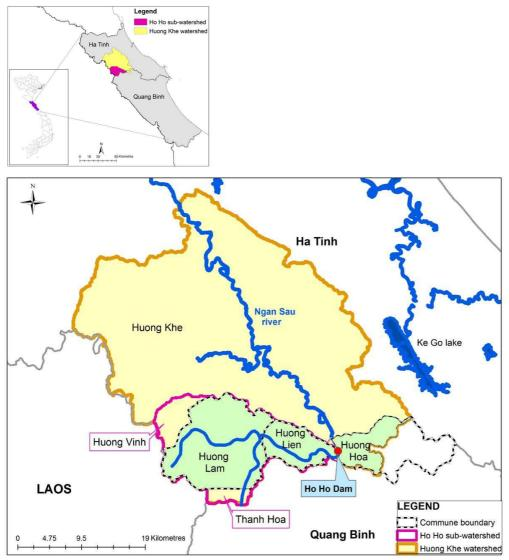


Figure 1. Location of Huong Khe watershed in Ha Tinh province and Ho Ho sub-watershed in Quang Binh province, north-central Viet Nam

1.2 Materials and methods

To produce the landcover map, we obtained remote sensing data (Landsat) for 1990, 2000 and 2010 and used the landuse maps from the Ministry of Natural Resources and Environment as a reference. Secondary data from the study site and also ground truthing were used to verify the landcover maps (Fig. 2).

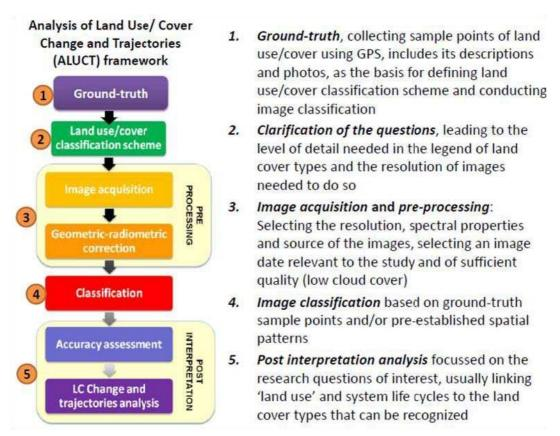


Figure 2. Framework of landuse/cover change analysis based on Dewi and Ekadinata (2013)

1.2.1 Image pre-processing

Before the landcover identification process, the clarity of Landsat images was improved by applying atmospheric correction and colour enhancement (Fig. 3). The 2014 image had some missing information due to a problem in the satellite sensor; therefore, another Landsat reference image was used to provide the missing data.

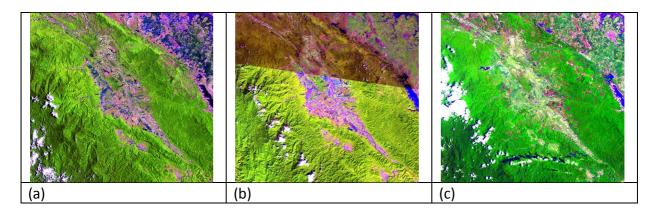


Figure 3. Landsat image for Huong Khe watershed, north-central Viet Nam in (a) 1990, (b) 2000 and (c) 2014

1.2.2 Image classification

In order to produce landcover maps from the satellite data, we applied an object-based classification technique and one of the important steps in object-based classification is the image segmentation process, for which we used multi-resolution segmentation in the Ecognition software *(http://www.ecognition.com/category/related-tags/object-based-classification)* (Fig. 3a). This process requires scrutiny in order to achieve an accurate classification result. In this study, we used different parameters to examine the effectiveness of the segmentation process. The step following segmentation is image classification, which assigns attribute values to the polygons. In order to classify the segmented images, we need to calculate image statistical parameters for each polygon including the mean and standard deviation of each image band. The image classification follows the landuse/cover system hierarchy developed by Dewi and Ekadinata (2013) (Fig. 4) with landuse types not existing in the study site such as mangroves, cacao, coconut, oil palm and dry land being removed from the classification process.

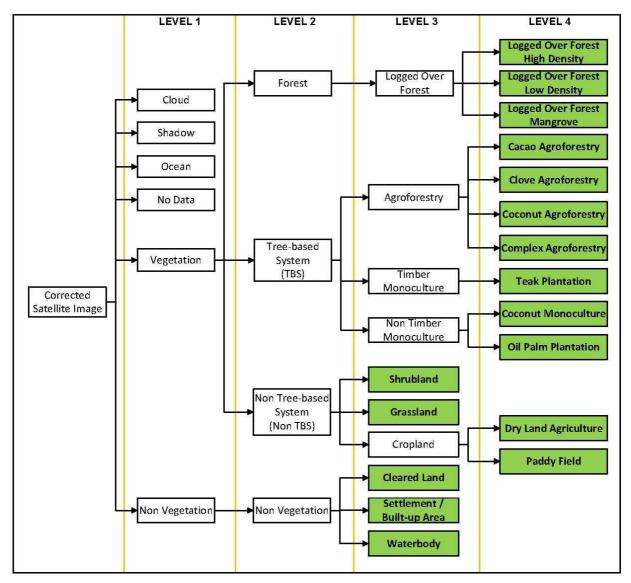
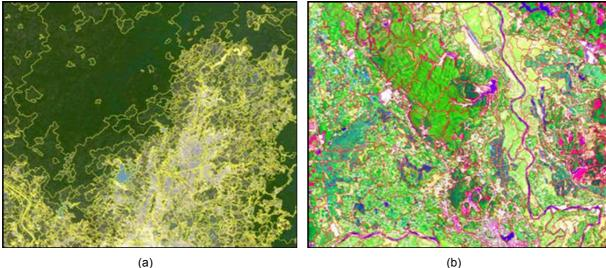


Figure 4. Landuse/cover system hierarchy for image classification used to classify landcover types in Huong Khe watershed, north-central Viet Nam based on Dewi and Ekadinata (2013)

We used WEKA (Waikato Environment for Knowledge Analysis), open-source software (http://www.cs.waikato.ac.nz/ml/weka/) for image classification. It contains tools for data pre-processing, classification, regression, clustering, association rules and visualization. Initially, after calculating statistical parameters for each polygon (the software can process an unlimited number of image channels), the sampling process uses image interpretation based on the segmentation results. The number of polygons for interpretation is about 5-10 percent of the total number of polygons. In this step, the accuracy of results will strongly depend on the accuracy of the sampling process. Subsequently, the attribute table with a 'sample class' column is imported into WEKA for classification. In this study, we chose 'random forest' as the classification algorithm type. All classifications were stored into a new column named 'predict class' in the attribute table. The next step was to export the image segments into a vector format (shape file) and overlay with the landuse map from MONRE using the Arc GIS software (Fig. 5). We needed to check the initial results and to identify the points in the produced maps to collect and compare with the field data.



(a)

Figure 5. Landsat image classification process that includes (a) Image segmentation and (b) Overlaid post-segmentation image on referenced landuse map

1.2.3 Map editing

To produce final landcover maps, the classification results (polygon boundary and attributes) should be compared with the field data and ground truthing. The field data were organized into an MS Access database that included GPS coordinates, date, time, location, landuse type and images. Table 1 shows the final landcover classification used to produce the landcover maps.

 Table 1. Final landcover classification to produce the landcover map of Huong Khe watershed, north-central Viet

 Nam

ld	Class	Acronym	Description
1	Undisturbed forest	UndFor	Primary natural forest
2	Logged over forest	LogFor	Secondary natural forest
8	Others agroforest	OtherAF	Trees on bare land, grass or cropland
10	Pulp plantation	Pulp	Planted forest for pulp production (Acacia)
11	Other forest plantations	OtherFP	Other planted forest types
12	Rubber monoculture	RubMono	Rubber plantation
15	Shrub	Shrub	Bare land with grass and shrubs
16	Annual crop land	Crop	Annual crops such as rice, maize, cassava, peanut
17	Grass	Grass	Grazing land
18	Shifting cultivation	StCult	Upland areas of maize, rice or cassava
19	Others cleared lands	OtherCL	Other bare lands
20	Settlement	Set	Residential and built-up areas
21	Waterbody	Water	Rivers, streams, lakes
22	Cloud and shadow	CSh	Areas under cloud and shadow on LANDSAT images

1.2.4 Accuracy assessment

Two methods are available to assess the accuracy of image classification namely 'field' that employs the ground data collection and 'room' with the reference dataset. In this study, we applied the second method using a K (Kappa) coefficient (*https://en.wikipedia.org/wiki/Cohen's_kappa*). K measures the percentage of data values in the main diagonal of the table and then adjusts these values based on the amount of conformity that could be expected due to chance alone. Two raters are asked to classify objects into category 1 and 2 producing a 2x2 table with a set of probability values. K values are less than or equal to 1. A unit value implies perfect conformity. An interpretation for a K values less than 1 can be: <0.2 = poor conformity, 0.2-<0.4 = fair conformity, 0.4-<0.6 = moderate conformity, 0.6-<0.8 = good conformity, and 0.8-<1 = very good conformity. When comparing landcover maps in 2000 and 2010 with forest maps obtained from the Forest Inventory and Planning Institute (FIPI) as a reference, the calculated K coefficient equals 0.49 and 0.51 for the 2000 and 2010 maps, respectively, which indicates that there is a moderate level of conformity between the landcover maps produced in this study and the forest maps.

1.2.5 Landuse/cover change analysis

The changes in landuse/cover were identified using the post classification technique (Dewi and Ekadinata 2013). The land cover maps in 1990, 2000 and 2014 were employed to produce the landuse change matrices for the periods 1990-2000, 2000-2014 and 1990-2014, for the Huong Khe watershed and the Ho Ho sub-watershed.

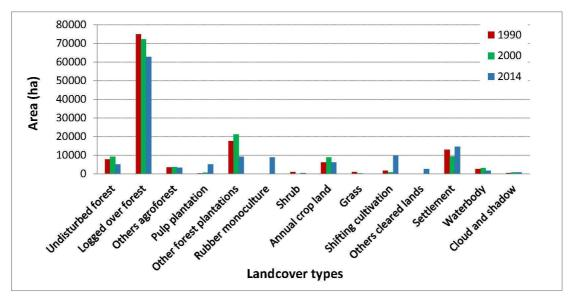
1.2.6 Drivers of landuse change based on local knowledge

In the segregated focus group discussions (FGDs) with men and women, we asked farmers to recall the changes in landuses from 2000 to 2014 and the related drivers. They identified five dominant landuses, namely natural forest, plantation forest, cropland, residential and paddy rice land. For a rapid appraisal of drivers of landuse change, we applied the DriLUC framework (van Noordwijk 2013) with a female-only group and a male-only group in each of the upstream and downstream communes of the sub-watershed. Each group consisted of nine people, involving 18 female and 18 male respondents per commune. The participants were representative of farmers from different age classes and land ownership status.

2. Results

2.1 Landuse change in Huong Khe watershed

Figure 6a shows the total area of each landcover type in the Huong Khe watershed in the three observed years. The total area of landcover change between 1990 and 2000 in this watershed was 9000 ha, with a significant increase up to 30000 ha in 2000-2014. The increase in rubber monoculture (8864 ha equivalent to a 7 percent net increase relative to the total watershed area), shifting cultivation with cassava (7597 ha, 6 percent), settlement (5213 ha, 4 percent), pulp plantation (4460 ha, 3 percent) and other cleared lands (2588 ha, 2 percent) dominated the landcover change in 2000-2014. Specifically, no cultivated land with the rubber monoculture landuse type was found in 2000. The landcover types with declining area in 2000-2014 included other forest plantations (11982 ha, 9 percent less in 2014 relative to total watershed area), logged over forest (9655 ha, 8 percent), undisturbed forest (4001 ha, 3 percent), annual crop lands (2638 ha, 2 percent), and water body (1631 ha, 1 percent).



(a)

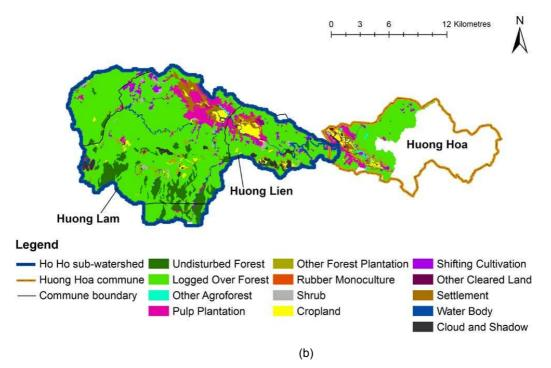


Figure 6. a) Landcover distribution and area in Huong Khe watershed in 1990, 2000, and 2014 and b) Landcover map of Ho Ho sub-watershed in 2014

2. 2 Landcover changes in Ho Ho sub-watershed

Figure 6b shows the landcover map of the Ho Ho sub-watershed in 2014 and Table 2 shows the landcover distribution and area in the sub-watershed in 1990, 2000 and 2014. The area of pulp plantation, shifting cultivation with cassava, annual crop lands with rice, maize, peanut, cassava, and other cleared lands increased from 2000 to 2014; while undisturbed forest and other forest plantation decreased. The area of undisturbed forest decreased by 1518 ha whereas other forest plantations decreased by 1267 ha. Specifically for the logged over forest that dominated the landscape of the sub-watershed, there was a substantial decrease of 1326 ha in 1990-2000, but then an increase of 609 ha in 2000-2014.

			Laı	nd area				
Landcover types	1990		2000		2014			
	ha	%	ha	%	ha	%		
Undisturbed forest	3724	14.3	3891	14.9	2373	9.1		
Logged over forest	19006	73.0	17680	67.9	18289	70.2		
Other agroforest	24	0.1	24	0.1	24	0.1		
Pulp plantation	345	1.3	459	1.8	1512	5.8		
Other forest plantations	620	2.4	1604	6.2	337	1.3		
Shrub	313	1.2	0	0	251	1.0		
Annual crop land	380	1.5	509	2.0	647	2.5		

Table 2. Landcover distribution and areas in Ho Ho sub-watershed in 1990, 2000 and 2014

			Lai	nd area		
Landcover types	1990		2000		2014	
	ha	%	ha	%	ha	%
Grass	68	0.3	0	0	0	0
Shifting cultivation	124	0.5	167	0.6	584	2.2
Other cleared land	0	0	2	0.0	91	0.3
Settlement	916	3.5	952	3.7	980	3.8
Water body	519	2.0	646	2.5	519	2.0
Cloud and Shadow	0	0	105	0.4	432	1.7

2.2.1 Landcover transition in Ho Ho sub-watershed between 1990 and 2000

The main landcover conversion between 1990 and 2000 includes transition of 1314 ha of logged over forest into undisturbed forest (Table 3). In the same time, however, 1035 ha of existing undisturbed forest was converted into logged over forest, which was equivalent to 28 percent of the undisturbed forest area in 1990. In that decade, a large area of logged over forest was converted into other forest plantations (1015 ha) and smaller amounts into pulp plantation (129 ha), annual crop lands (115 ha), and shifting cultivation (65 ha).

1990\2000	UndFor	LogFor	OtherAF	Pulp	OtherFP	Crop	StCult	OtherCL	Set	Water	CSh
UndFor	2556	1035			11	24	9		7	48	33
LogFor	1314	16170		129	1015	115	65	0		125	71
OtherAF			24								
Pulp		43		254	7	12	11		18		
OtherFP		145		46	417				13		
Shrub		227			86						
Crop		6			11	328		0	36		
Grass					31	4		2	31		
StCult	6	9		30	25		53				
Set		9				28	24		846	9	
Water	15	37					5	0		463	

Table 3. Landcover transition in Ho Ho sub-watershed between 1990 and 2000

2.2.2 Landcover transition in Ho Ho sub-watershed between 2000 and 2014

A massive conversion of undisturbed forest (1600 ha) into logged over forest occurred in 2000-2014 (Table 4). In the same period, 444 ha of logged over forest was converted into pulp plantation, 302 ha into other forest plantations and 529 ha into shifting cultivation with cassava. A substantial conversion also occurred in other forest plantations with 978 ha into logged over forests and 590 ha into pulp plantation.

2000\2014	UndFor	LogFor	OtherAF	Pulp	OtherFP	Shrub	Crop	StCult	OtherCL	Set	Water	CSh
UndFor	2164	1600		0	35	24	19		5		3	40
LogFor	189	15379		444	302	149	150	529	6	128	26	378
OtherAF			24									
Pulp		61		386		12						
OtherFP		978	0	590	0	36	0					
Crop		57		12			441					
StCult		70				30	2	0	20	44		
OtherCL							0		2			
Set		20		79			36	21	13	783		
Water		56						32	44	25	489	
CSh	20	68						2				14

Table 4. Landcover transition in Ho Ho sub-watershed between 2000 and 2014

2.3 Landcover distribution in upstream commune of Ho Ho sub-watershed

In the upstream (Huong Lam and Huong Lien) commune, the area of pulp plantation increased substantially from 334 ha in 1990 to 1440 ha in 2014 (Table 5). Shifting cultivation with cassava and annual crop lands also expanded by 416 ha and 243 ha, respectively, during that period. Undisturbed forest cover decreased by 890 ha, logged over forest by 1042 ha, and other forest plantation types by 1244 ha.

Table 5. Landcover distribution and areas in the upstream commune of Ho Ho sub-watershed in 1990, 2000 and2014

			Land	area		
Landcover types	1990 ha	%	2000 ha	%	2014 ha	%
Undisturbed forest	2698	12.6	2551	11.9	1808	8.4
Logged over forest	15532	72.4	14558	67.9	14490	67.6
Other agroforest	24	0.1	24	0.1	24	0.1
Pulp plantation	334	1.6	458	2.1	1440	6.7
Other forest plantation	580	2.7	1554	7.2	309	1.4
Shrub	309	1.4	0	0	227	1.1
Annual crop lands	380	1.8	505	2.4	623	2.9
Grass	66	0.3	0	0	0	0
Shifting cultivation	117	0.5	138	0.6	533	2.5
Other cleared land	0	0	0	0	80	0.4
Settlement	916	4.3	952	4.4	975	4.5
Water body	490	2.3	611	2.8	507	2.4
Cloud and shadow	0	0	94	0.4	428	2.0

2.3.1 Landcover transition in upstream commune from 1990 to 2000

Massive forest degradation occurred in the upstream commune of the Ho Ho sub-watershed with 809 ha of undisturbed forest converted into logged over forest (Table 6). In the same period, due to natural regeneration, 788 ha of logged over forest was converted into undisturbed forest while another 978 ha were cleared into other forest plantations.

1990\2000	UndFor	LogFor	OtherAF	Pulp	OtherFP	Crop	StCult	Set	Water	CSh
UndFor	1763	809			11	22	6	7	46	33
LogFor	788	13314		129	978	113	51		97	61
OtherAF			24							
Pulp		43		254	7	12		18		
OtherFP		116		45	406			13		
Shrub		227			83					
Crop		6			11	328		36		
Grass					31	4		31		
StCult		9		30	25		53			
Set		9				28	24	846	9	
Water		26					5		458	

Table 6. Landcover transition in upstream commune of Ho Ho sub-watershed from 1990 to 2000

2.3.2 Landcover transition in upstream commune from 2000 to 2014

In this decade, 338 ha of logged over forest and 575 ha of other forest plantations were converted to pulp plantation with acacia (Table 7). A large conversion of logged over forest into cultivated land also occurred including 281 ha into other forest plantations, 139 ha into croplands, 128 ha into shifting cultivations and 128 ha into settlement. We also observed 943 ha in transition from other forest plantations to logged over forest. This explains why the total area of logged over forest remained stable during 2000-2014.

2000\2014	UndFor	LogFor	OtherAF	Pulp	OtherFP	Shrub	Crop	StCult	OtherCL	Set	Water	CSh
UndFor	1666	805			28		12					40
LogFor	121	12454		388	281	149	139	490	6	128	26	375
OtherAF			24									
Pulp		61		386		12						
OtherFP		943		575	0	36						
Crop		57		12			436					
StCult		51				30		0	16	40		
Set		20		79			36	21	13	783		
Water		40						23	44	24	480	
CSh	20	60										14

Table 7. Landcover transition in upstream commune of Ho Ho sub-watershed from 2000 to 2014

2.3.3 Drivers of landuse change in upstream according to local knowledge

Local people claimed there was a decrease in the annual crop area over the period 2000-2014. The male group identified landslides as the sole cause, while the female group highlighted flash flooding as one of the main drivers that leads to landslides, riverbank erosion and destruction to agricultural plots (Table 8). Another driver was land conversion into paddy or settlement. In general, however, the area of paddy was considered to also have decreased due to landslides and the lack of irrigation as a consequence of drought. Consequently, locals converted paddy areas into other landuse types. Due to the growing population, forest lands were allocated for livelihood, and with illegal logging, reduced the area of natural forests in the upstream commune. The afforestation program induced massive conversion of natural forests (mostly logged over forest) into acacia plantation. Related to the change in the area of paddy and annual crops, female groups could identify more specific drivers than the males, most likely because women were involved mainly in agriculture while men focused more on the forestry areas.

Table 8. Drivers of historical landuse changes (2000-2014) based on local knowledge in the upstream commune ofHo Ho sub-watershed

Landuse change 2000-2014	Drivers according to males	Drivers according to females
Less area of annual crops	Landslides	Flash flooding causing landslides and riverbank erosion, and destruction of annual crop plots Conversion into paddy or settlement
Less area of paddy	Landslides Lack of irrigation	Flash flooding causing landslides and riverbank erosion, and destruction of paddy plots Drought
More area of settlement	Growing population	Growing population
Natural (i.e. undisturbed or logged over) forests to acacia	Planted forest expansion program (i.e. land allocation by the government to local people and support for open acacia plantation)	Planted forest expansion program (i.e. land allocation by the government to local people and support for open acacia plantation)
Less area of natural forests	Conversion into plantation Illegal logging	Conversion into plantation Illegal logging

2.4 Landcover distribution in downstream commune of Ho Ho sub-watershed

In 2000-2014, pulp plantation with acacia increased by 360 ha (equivalent to 8.6 percent of the total sub-watershed area) in the downstream commune of the sub-watershed (Table 9). The population also grew rapidly and required 182 ha of land for conversion into settlements. The area of logged over forest as the dominant landcover type expanded by 154 ha due to transition from other landcover/use types. In the downstream commune, no undisturbed forests remained in 2014.

Table 9. Landcover distribution and areas in the downstream commune of Ho Ho sub-watershed in 1990, 2000 and2014

			La	nd area		
Landcover types	1990 ha	%	2000 ha	%	2014 ha	%
Undisturbed Forest	18	0.4	7	0.2	0	0
Logged Over Forest	3010	71.5	2743	65.2	2897	68.8
Other Agroforest	64	1.5	106	2.5	87	2.1
Pulp Plantation	0	0	0	0	360	8.6
Other Forest Plantation	243	5.8	717	17.0	126	3.0
Shrub	174	4.1	29	0.7	11	0.3
Cropland	399	9.5	383	9.1	218	5.2
Grass	49	1.2	0	0	0	0
Shifting Cultivation	4	0.1	0	0	111	2.6
Other Cleared Land	0	0	67	1.6	79	1.9
Settlement	132	3.1	78	1.9	260	6.2
Water body	116	2.8	80	1.9	60	1.4

2.4.1 Landcover transition in downstream commune from 1990 to 2000

The most evident landuse conversions in the downstream commune between 1990 and 2000 were 322 ha of logged over forest and 128 ha of shrub into other forest plantation (Table 10). In this decade, the remaining 18 ha of undisturbed forest were degraded into logged over forest.

1990/2000	UndFor	LogFor	OtherAF	OtherFP	Shrub	Crop	OtherCL	Set	Water
UndFor	0	18							
LogFor	0	2673	1	322	1	3	4		4
OtherAF		1	59	3		0	0		0
OtherFP		10	3	223	1	3	0		2
Shrub		31	2	128	12	1			
Crop		9	23	31	13	250	45	20	8
Grass		0	12	6	1	26	3		
StCult			2	1		1			
Set		0	1	1		69	4	59	
Water	7	0	1	1		30	12		65

Table 10. Landcover transition in downstream commune of Ho Ho sub-watershed from 1990 to 2000

2.4.2 Landcover transition in downstream commune from 2000 to 2014

In 2000-2014, land conversion was less than in 1990-2000 (Table 11). The largest conversions consisted of 495 ha of other forest plantation into logged over forest (203 ha) and pulp plantation (292 ha). Due to the growing population, 159 ha of cropland were converted into settlement.

2000/2014	UndFor	LogFor	OtherAF	Pulp	OtherFP	Shrub	Crop	StCult	OtherCL	Set	Water
UndFor		0					7				
LogFor	0	2677		56	0		2	8	0		
OtherAF			41	9	4		1	33		18	
OtherFP		203	40	292	121		2	52	0	7	
Shrub		12			1	0	0	7	0	9	
Crop		4	5	1	0	11	170	2	31	159	
OtherCL		1		0			11	0	45	10	
Set			2				24		0	53	
Water		0		2			1	9	2	5	60

Table 11. Landcover transition in downstream commune of Ho Ho sub-watershed from 2000 to 2014

2.4.3 Drivers of landuse change in downstream according to local knowledge

In the downstream commune, landslides and conversion into paddy fields resulted in a decrease in the area of annual crops during 2000-2014 (Table 12). The female group added low economic value as another factor inducing conversion. The male and female groups had contrasting views regarding the change in paddy area. The male group claimed landslides from a hydropower plant reduced the area of paddy field in the downstream commune. The female group didn't mention the landslide problem, but instead highlighted the improved irrigation system in some villages in the commune, which had triggered conversion of maize into paddy fields. Locals in the upstream and downstream communes had similar views about the declining area of natural forest. The growing population requiring more land to be allocated to sustain livelihoods, subsequent conversion to acacia plantations, and over logging were identified as the main causes of forest conversion.

Landuse change 2000-2014	Drivers according to male	Drivers according to female
Less area of annual crops	Landslides from the hydropower plant Change to paddy because of better irrigation system	Landslides Change to paddy Low economic value
More areas of paddy according to females and less area of paddy according to males	Landslides from the hydropower plant	Better irrigation system Conversion from maize into paddy
More areas of settlement	New public lands managed by communal office (public lands are also considered as 'settlement')	Growing population Better infrastructure Need more stables for animals
Natural (undisturbed or logged over) forests to acacia	Growing population needs more land allocated to sustain livelihoods	Growing population needs more lands to sustain livelihoods
Less area of natural forests	-	Expansion of plantation forest (acacia) Over logging

 Table 12. Drivers of historical landuse changes (2000-2014) based on local knowledge in the downstream commune of Ho Ho sub-watershed

3. Discussion

Local people made a differentiation between paddy and annual crops (such as maize, cassava, peanuts and beans), while spatial analysis classified both as cropland. On the other hand, the term 'natural forest' was used by both the male and female groups in the interviews to include undisturbed forest, logged over forest and other forest plantations that could be clearly differentiated by the spatial analysis. Local people could not distinguish among different types of natural forest.

In the upstream commune of the Ho Ho sub-watershed, local knowledge confirmed a decrease in the area of annual crops; whereas the opposite result was obtained from the spatial analysis. Most likely, local people only noticed landuse conversion at the smaller, village scale resulting in an incomplete picture of the change in annual crop area at the commune level. However, only through interviews with local people, can drivers of landuse change such as landslides and water scarcity be identified. Interestingly, compared to the men, the women seem to be able to define more specifically the drivers of change for agricultural land such as annual crops and paddy. This is likely related to their daily activities in handling household consumption needs and selling products, so the women are more aware of the transition of agricultural land. We expected a more specific response from the male groups on the change in area of forestry land due to their stronger involvement in forestry business than women. The drivers analysis (Tables 9 and 13) though does not support this hypothesis.

With regard to forests, the local people claimed there had been a decrease in the area of natural forest in the downstream commune. In the spatial analysis, however, the total area of logged over forest increased slightly, but the total area of all types of forests including undisturbed forest and other forest plantation declined during 2000-2014.

In the Huong Khe watershed, the growing population and the plantation forest expansion program of mainly rubber or acacia, were responsible for a massive forest conversion into plantation. In 2000-2014, the total area of rubber monoculture plantation increased dramatically from nothing to 9000 ha. Local people also expanded shifting cultivation with the area of cassava in upland areas increasing by 10 times during 14 years to reach 9740 ha. The area of settlement expanded by 50 percent in 2000-2014. In the Ho Ho sub-watershed, forest conversion into acacia plantation also occurred, especially during the last decade (2000-2014).

Like many other tropical countries, Viet Nam also implements a large-scale afforestation program and devolution of landuse rights, although their impact on enhancing livelihoods and environmental quality is still debated (Clement and Amezaga 2009). Sandewall et al. (2010) claimed the program induced a change in smallholders' livelihoods from subsistence to a cash-based orientation, diversified the sources of household income, and notably contributed to the landuse mosaic change from the dominating natural forests into farm-based plantations. Particularly in the Ho Ho sub-watershed, a massive conversion of poor natural forests to acacia plantation took place from 2000 due to the afforestation program. Supported by a well-established market-value chain among other supporting factors such as a seedling subsidy and the introduction of N-fixing tree species that could improve soil fertility, farmers converted extensive areas of allocated forest land into acacia plantation. Tree seedlings

were initially provided by the government and subsequently local people established their own nurseries. The farmers marketed the timbers to local pulp industries that could absorb the wood supply. Acacia is a fast growing species, with yields harvested generally 6-7 years after planting. Pietrzak (2010) reported that in central Viet Nam, most rural upland villagers did not have secured land tenure, yet they grew acacia trees as part of a long-term livelihood strategy for a variety of benefits, apart from earning income.

Interviews with the local people revealed that the expansion in the forest plantation area through planting acacia will most likely continue steadily into the future, driven by a stable market as well as the good perception the locals have regarding acacia plantation that can presumably provide environmental benefits such as landslide prevention, ability to store soil water and micro-climate regulation. On the other hand, the areas of paddy, which supply the country's main staple food, will most likely continue to decrease along with limiting water availability for irrigation. Local people indirectly foresaw more severe drought will occur in the future and this will suppress landuse systems that largely depend on a regular water supply. A steady decline in forest area was also predicted as a consequence of land conversion into settlements and infrastructure developments.

4. Conclusions

During the last few decades (1990-2014), in the Huong Khe watershed, we noticed a massive conversion of natural forest from undisturbed or logged over forest into rubber or acacia plantation for the pulp industry. The growing population required more lands allocated to sustain livelihoods, and this usually, if not always, involved the allocation of forests land, mostly poor natural forest or logged over forest. The livelihood pressure also induced land conversions into shifting cultivation with maize or cassava or into settlements. In the Ho Ho sub-watershed, a similar pattern was observed. Forest degradation from undisturbed forest into logged over forest prevailed in many areas in the landscape, and due to the afforestation program, we found a large area had been converted from poor natural forest into acacia plantation. This analysis of landcover/use distribution and change is an important element in understanding vulnerability and how the local people view and value tree-based systems and tree planting as a potential solution to enhance livelihoods and environmental resilience in the sub-watershed.

5. References

- Clement F and Amezaga JF. 2009. Afforestation and forestry land allocation in northern Vietnam: Analysing the gap between policy intentions and outcomes. Land Use Policy 26: 458–470.
- Dam VB, Mulia R, Catacutan D. 2015. Local knowledge on the role of trees to enhance livelihoods and ecosystem services in Ho Ho sub-watershed, north-central Viet Nam. Working paper No. 218. Ha Noi, Viet Nam. World Agroforestry Centre (ICRAF), Southeast Asia Regional Program. 14 pp.
- Dam VB, Mulia R, Catacutan D, Nguyen MP. 2015. Project site profile, Ho Ho Sub-watershed, Ha Tinh and Quang Binh Provinces, Viet Nam. World Agroforestry Centre (ICRAF), Southeast Asia Regional Program. 23 pp.
- Dewi S and Ekadinata A. 2013. Analysis of land-use and cover trajectory (ALUCT). In: Negotiation-support toolkit for learning landscapes. Van Noordwijk M, Lusiana B, Leimona B, Dewi S, Wulandari D (Eds.). World Agroforestry Centre (ICRAF), Southeast Asia Regional Program, Indonesia, pp 110-117.
- Hoang MH, van Noordwijk M, Fox J, Thomas D, Sinclair F, Catacutan D, Öborn I, Simons T. 2014. Are trees buffering ecosystems and livelihoods in agricultural landscapes of the Lower Mekong Basin? Consequences for climate-change adaptation. Working Paper No. 177. World Agroforestry Centre (ICRAF) Southeast Asia Regional Program, Indonesia. DOI: 10.5716/WP14047.PDF.
- Mulia R, Dam VB, Catacutan D. 2015. Vulnerability and adaptive capacity of smallholder farmers in Ho Ho sub-watershed, north-central Viet Nam. Working paper No. 217. Ha Noi, Viet Nam. World Agroforestry Centre (ICRAF), Southeast Asia Regional Program. 11 pp.
- Nguyen Q, Hoang MH, Öborn I, van Noordwijk M. 2013. Multipurpose agroforestry as a climate change resiliency option for farmers: An example of local adaptation in Vietnam. Climatic Change 117: 241–257. DOI 10.1007/s10584-012-0550-1.
- van Noordwijk M. 2013. Rapid appraisal of drivers of landuse change (DriLUC). In: Negotiation-support toolkit for learning landscapes. van Noordwijk M, Lusiana B, Leimona B, Dewi S, Wulandari D (Eds.). World Agroforestry Centre (ICRAF) Southeast Asia Regional Program, Indonesia, pp 27-33.
- Pfund JL, Watts JD, Boissière M, Boucard A, Bullock RM, Ekadinata A, Dewi S, Feintrenie L, Levang P, Rantala S, Sheil D, Sunderland T, Urech ZL. 2011. Understanding and integrating local perceptions of trees and forests into incentives for sustainable landscape management. Environmental Management 48 (2), 334-349. doi:10.1007/s00267-011-9689-1.
- Pietrzak R. 2010. Forest-based livelihoods in central Vietnam: An examination of acacia commodity chain: A case from Thua Thien Hue, Vietnam. Theses and dissertations (comprehensive). Paper 963. Wilfrid Laurier University, Canada.
- Sandewall M, Ohlsson B, Sandewall RK, Viet LS. 2010. The expansion of farm-based plantation forestry in Vietnam. AMBIO 39:567–579. DOI 10.1007/s13280-010-0089-1.

WORKING PAPERS WITH DOIS

2005

- 1. Agroforestry in the drylands of eastern Africa: a call to action
- 2. Biodiversity conservation through agroforestry: managing tree species diversity within a network of community-based, nongovernmental, governmental and research organizations in western Kenya.
- 3. Invasion of *prosopis juliflora* and local livelihoods: Case study from the Lake Baringo area of Kenya
- 4. Leadership for change in farmers organizations: Training report: Ridar Hotel, Kampala, 29th March to 2nd April 2005.
- 5. Domestication des espèces agroforestières au Sahel : situation actuelle et perspectives
- 6. Relevé des données de biodiversité ligneuse: Manuel du projet biodiversité des parcs agroforestiers au Sahel
- 7. Improved land management in the Lake Victoria Basin: TransVic Project's draft report.
- 8. Livelihood capital, strategies and outcomes in the Taita hills of Kenya
- 9. Les espèces ligneuses et leurs usages: Les préférences des paysans dans le Cercle de Ségou, au Mali
- 10. La biodiversité des espèces ligneuses: Diversité arborée et unités de gestion du terroir dans le Cercle de Ségou, au Mali

- 11. Bird diversity and land use on the slopes of Mt. Kilimanjaro and the adjacent plains, Tanzania
- 12. Water, women and local social organization in the Western Kenya Highlands
- 13. Highlights of ongoing research of the World Agroforestry Centre in Indonesia
- 14. Prospects of adoption of tree-based systems in a rural landscape and its likely impacts on carbon stocks and farmers' welfare: The FALLOW Model Application in Muara Sungkai, Lampung, Sumatra, in a 'Clean Development Mechanism' context
- 15. Equipping integrated natural resource managers for healthy Agroforestry landscapes.
- 17. Agro-biodiversity and CGIAR tree and forest science: approaches and examples from Sumatra.
- 18. Improving land management in eastern and southern Africa: A review of policies.
- 19. Farm and household economic study of Kecamatan Nanggung, Kabupaten Bogor, Indonesia: A socio-economic base line study of Agroforestry innovations and livelihood enhancement.
- 20. Lessons from eastern Africa's unsustainable charcoal business.
- 21. Evolution of RELMA's approaches to land management: Lessons from two decades of research and development in eastern and southern Africa
- 22. Participatory watershed management: Lessons from RELMA's work with farmers in eastern Africa.
- 23. Strengthening farmers' organizations: The experience of RELMA and ULAMP.
- 24. Promoting rainwater harvesting in eastern and southern Africa.
- 25. The role of livestock in integrated land management.
- 26. Status of carbon sequestration projects in Africa: Potential benefits and challenges to scaling up.
- 27. Social and Environmental Trade-Offs in Tree Species Selection: A Methodology for Identifying Niche Incompatibilities in Agroforestry [*Appears as AHI Working Paper no. 9*]
- 28. Managing tradeoffs in agroforestry: From conflict to collaboration in natural resource management. *[Appears as AHI Working Paper no. 10]*
- 29. Essai d'analyse de la prise en compte des systemes agroforestiers pa les legislations forestieres au Sahel: Cas du Burkina Faso, du Mali, du Niger et du Senegal.
- 30. Etat de la recherche agroforestière au Rwanda etude bibliographique, période 1987-2003

- 31. Science and technological innovations for improving soil fertility and management in Africa: A report for NEPAD's Science and Technology Forum.
- 32. Compensation and rewards for environmental services.
- 33. Latin American regional workshop report compensation.
- 34. Asia regional workshop on compensation ecosystem services.
- 35. Report of African regional workshop on compensation ecosystem services.
- 36. Exploring the inter-linkages among and between compensation and rewards for ecosystem services CRES and human well-being
- 37. Criteria and indicators for environmental service compensation and reward mechanisms: realistic, voluntary, conditional and pro-poor
- 38. The conditions for effective mechanisms of compensation and rewards for environmental services.
- 39. Organization and governance for fostering Pro-Poor Compensation for Environmental Services.
- 40. How important are different types of compensation and reward mechanisms shaping poverty and ecosystem services across Africa, Asia & Latin America over the Next two decades?
- 41. Risk mitigation in contract farming: The case of poultry, cotton, woodfuel and cereals in East Africa.
- 42. The RELMA savings and credit experiences: Sowing the seed of sustainability
- 43. Yatich J., Policy and institutional context for NRM in Kenya: Challenges and opportunities for Landcare.
- 44. Nina-Nina Adoung Nasional di So! Field test of rapid land tenure assessment (RATA) in the Batang Toru Watershed, North Sumatera.
- 45. Is Hutan Tanaman Rakyat a new paradigm in community based tree planting in Indonesia?
- 46. Socio-Economic aspects of brackish water aquaculture (*Tambak*) production in Nanggroe Aceh Darrusalam.
- 47. Farmer livelihoods in the humid forest and moist savannah zones of Cameroon.
- 48. Domestication, genre et vulnérabilité : Participation des femmes, des Jeunes et des catégories les plus pauvres à la domestication des arbres agroforestiers au Cameroun.
- 49. Land tenure and management in the districts around Mt Elgon: An assessment presented to the Mt Elgon ecosystem conservation programme.
- 50. The production and marketing of leaf meal from fodder shrubs in Tanga, Tanzania: A pro-poor enterprise for improving livestock productivity.
- 51. Buyers Perspective on Environmental Services (ES) and Commoditization as an approach to liberate ES markets in the Philippines.
- 52. Towards Towards community-driven conservation in southwest China: Reconciling state and local perceptions.
- 53. Biofuels in China: An Analysis of the Opportunities and Challenges of Jatropha curcas in Southwest China.
- 54. Jatropha curcas biodiesel production in Kenya: Economics and potential value chain development for smallholder farmers
- 55. Livelihoods and Forest Resources in Aceh and Nias for a Sustainable Forest Resource Management and Economic Progress
- 56. Agroforestry on the interface of Orangutan Conservation and Sustainable Livelihoods in Batang Toru, North Sumatra.
- 57. Assessing Hydrological Situation of Kapuas Hulu Basin, Kapuas Hulu Regency, West Kalimantan.
- 58. Assessing the Hydrological Situation of Talau Watershed, Belu Regency, East Nusa Tenggara.

- 59. Kajian Kondisi Hidrologis DAS Talau, Kabupaten Belu, Nusa Tenggara Timur.
- 60. Kajian Kondisi Hidrologis DAS Kapuas Hulu, Kabupaten Kapuas Hulu, Kalimantan Barat.
- 61. Lessons learned from community capacity building activities to support agroforest as sustainable economic alternatives in Batang Toru orang utan habitat conservation program (Martini, Endri et al.)
- 62. Mainstreaming Climate Change in the Philippines.
- 63. A Conjoint Analysis of Farmer Preferences for Community Forestry Contracts in the Sumber Jaya Watershed, Indonesia.
- 64. The highlands: a shared water tower in a changing climate and changing Asia
- 65. Eco-Certification: Can It Deliver Conservation and Development in the Tropics.
- 66. Designing ecological and biodiversity sampling strategies. Towards mainstreaming climate change in grassland management.
- 67. Towards mainstreaming climate change in grassland management policies and practices on the Tibetan Plateau
- 68. An Assessment of the Potential for Carbon Finance in Rangelands
- 69 ECA Trade-offs Among Ecosystem Services in the Lake Victoria Basin.
- 69. The last remnants of mega biodiversity in West Java and Banten: an in-depth exploration of RaTA (Rapid Land Tenure Assessment) in Mount Halimun-Salak National Park Indonesia
- 70. Le business plan d'une petite entreprise rurale de production et de commercialisation des plants des arbres locaux. Cas de quatre pépinières rurales au Cameroun.
- 71. Les unités de transformation des produits forestiers non ligneux alimentaires au Cameroun. Diagnostic technique et stratégie de développement Honoré Tabuna et Ingratia Kayitavu.
- 72. Les exportateurs camerounais de safou (Dacryodes edulis) sur le marché sous régional et international. Profil, fonctionnement et stratégies de développement.
- 73. Impact of the Southeast Asian Network for Agroforestry Education (SEANAFE) on agroforestry education capacity.
- 74. Setting landscape conservation targets and promoting them through compatible land use in the Philippines.
- 75. Review of methods for researching multistrata systems.
- 76. Study on economical viability of *Jatropha curcas* L. plantations in Northern Tanzania assessing farmers' prospects via cost-benefit analysis
- 77. Cooperation in Agroforestry between Ministry of Forestry of Indonesia and International Center for Research in Agroforestry
- 78. "China's bioenergy future. an analysis through the Lens if Yunnan Province
- 79. Land tenure and agricultural productivity in Africa: A comparative analysis of the economics literature and recent policy strategies and reforms
- 80. Boundary organizations, objects and agents: linking knowledge with action in Agroforestry watersheds
- 81. Reducing emissions from deforestation and forest degradation (REDD) in Indonesia: options and challenges for fair and efficient payment distribution mechanisms

- 82. Mainstreaming climate change into agricultural education: challenges and perspectives
- 83. Challenging conventional mindsets and disconnects in conservation: the emerging role of ecoagriculture in Kenya's landscape mosaics

- 84. Lesson learned RATA garut dan bengkunat: suatu upaya membedah kebijakan pelepasan kawasan hutan dan redistribusi tanah bekas kawasan hutan
- 85. The emergence of forest land redistribution in Indonesia
- 86. Commercial opportunities for fruit in Malawi
- 87. Status of fruit production processing and marketing in Malawi
- 88. Fraud in tree science
- 89. Trees on farm: analysis of global extent and geographical patterns of agroforestry
- 90. The springs of Nyando: water, social organization and livelihoods in Western Kenya
- 91. Building capacity toward region-wide curriculum and teaching materials development in agroforestry education in Southeast Asia
- 92. Overview of biomass energy technology in rural Yunnan (Chinese English abstract)
- 93. A pro-growth pathway for reducing net GHG emissions in China
- 94. Analysis of local livelihoods from past to present in the central Kalimantan Ex-Mega Rice Project area
- 95. Constraints and options to enhancing production of high quality feeds in dairy production in Kenya, Uganda and Rwanda

- 96. Agroforestry education in the Philippines: status report from the Southeast Asian Network for Agroforestry Education (SEANAFE)
- 97. Economic viability of Jatropha curcas L. plantations in Northern Tanzania- assessing farmers' prospects via cost-benefit analysis.
- 98. Hot spot of emission and confusion: land tenure insecurity, contested policies and competing claims in the central Kalimantan Ex-Mega Rice Project area
- 99. Agroforestry competences and human resources needs in the Philippines
- 100. CES/COS/CIS paradigms for compensation and rewards to enhance environmental Services
- 101. Case study approach to region-wide curriculum and teaching materials development in agroforestry education in Southeast Asia
- 102. Stewardship agreement to reduce emissions from deforestation and degradation (REDD): Lubuk Beringin's Hutan Desa as the first village forest in Indonesia
- 103. Landscape dynamics over time and space from ecological perspective
- 104. Komoditisasi atau koinvestasi jasa lingkungan: skema imbal jasa lingkungan program peduli sungai di DAS Way Besai, Lampung, Indonesia
- 105. Improving smallholders' rubber quality in Lubuk Beringin, Bungo district, Jambi province, Indonesia: an initial analysis of the financial and social benefits
- 106. Rapid Carbon Stock Appraisal (RACSA) in Kalahan, Nueva Vizcaya, Philippines
- 107. Tree domestication by ICRAF and partners in the Peruvian Amazon: lessons learned and future prospects in the domain of the Amazon Initiative eco-regional program
- 108. Memorias del Taller Nacional: "Iniciativas para Reducir la Deforestación en la region Andino -Amazónica", 09 de Abril del 2010. Proyecto REALU Peru
- 109. Percepciones sobre la Equidad y Eficiencia en la cadena de valor de REDD en Perú –Reporte de Talleres en Ucayali, San Martín y Loreto, 2009. Proyecto REALU-Perú.
- 110. Reducción de emisiones de todos los Usos del Suelo. Reporte del Proyecto REALU Perú Fase 1
- 111. Programa Alternativas a la Tumba-y-Quema (ASB) en el Perú. Informe Resumen y Síntesis de la Fase II. 2da. versión revisada

- 112. Estudio de las cadenas de abastecimiento de germoplasma forestal en la amazonía Boliviana
- 113. Biodiesel in the Amazon
- 114. Estudio de mercado de semillas forestales en la amazonía Colombiana
- 115. Estudio de las cadenas de abastecimiento de germoplasma forestal en Ecuador http://dx.doi.org10.5716/WP10340.PDF
- 116. How can systems thinking, social capital and social network analysis help programs achieve impact at scale?
- 117. Energy policies, forests and local communities in the Ucayali Region, Peruvian Amazon
- 118. NTFPs as a Source of Livelihood Diversification for Local Communities in the Batang Toru Orangutan Conservation Program
- 119. Studi Biodiversitas: Apakah agroforestry mampu mengkonservasi keanekaragaman hayati di DAS Konto?
- 120. Estimasi Karbon Tersimpan di Lahan-lahan Pertanian di DAS Konto, Jawa Timur
- 121. Implementasi Kaji Cepat Hidrologi (RHA) di Hulu DAS Brantas, Jawa Timur. http://dx.doi.org/10.5716/WP10338.PDF
- 122. Kaji Cepat Hidrologi di Daerah Aliran Sungai Krueng Peusangan, NAD, Sumatra http://dx.doi.org/10.5716/WP10337.PDF
- 123. A Study of Rapid Hydrological Appraisal in the Krueng Peusangan Watershed, NAD, Sumatra. http://dx.doi.org/10.5716/WP10339.PDF

- 124. An Assessment of farm timber value chains in Mt Kenya area, Kenya
- 125. A Comparative financial analysis of current land use systems and implications for the adoption of improved agroforestry in the East Usambaras, Tanzania
- 126. Agricultural monitoring and evaluation systems
- 127. Challenges and opportunities for collaborative landscape governance in the East Usambara Mountains, Tanzania
- 128. Transforming Knowledge to Enhance Integrated Natural Resource Management Research, Development and Advocacy in the Highlands of Eastern Africa <u>http://dx.doi.org/10.5716/WP11084.PDF</u>
- 129. Carbon-forestry projects in the Philippines: potential and challenges The Mt Kitanglad Range forestcarbon development http://dx.doi.org10.5716/WP11054.PDF
- 130. Carbon forestry projects in the Philippines: potential and challenges. The Arakan Forest Corridor forest-carbon project. <u>http://dx.doi.org10.5716/WP11055.PDF</u>
- 131. Carbon-forestry projects in the Philippines: potential and challenges. The Laguna Lake Development Authority's forest-carbon development project. <u>http://dx.doi.org/10.5716/WP11056.PDF</u>
- 132. Carbon-forestry projects in the Philippines: potential and challenges. The Quirino forest-carbon development project in Sierra Madre Biodiversity Corridor <u>http://dx.doi.org10.5716/WP11057.PDF</u>
- 133. Carbon-forestry projects in the Philippines: potential and challenges. The Ikalahan Ancestral Domain forest-carbon development <u>http://dx.doi.org10.5716/WP11058.PDF</u>
- 134. The Importance of Local Traditional Institutions in the Management of Natural Resources in the Highlands of Eastern Africa. http://dx.doi.org/10.5716/WP11085.PDF
- 135. Socio-economic assessment of irrigation pilot projects in Rwanda. <u>http://dx.doi.org/10.5716/WP11086.PDF</u>
- 136. Performance of three rambutan varieties (*Nephelium lappaceum* L.) on various nursery media. <u>http://dx.doi.org/10.5716/WP11232.PDF</u>

- 137. Climate change adaptation and social protection in agroforestry systems: enhancing adaptive capacity and minimizing risk of drought in Zambia and Honduras http://dx.doi.org/10.5716/WP11269.PDF
- 138. Does value chain development contribute to rural poverty reduction? Evidence of asset building by smallholder coffee producers in Nicaragua <u>http://dx.doi.org/10.5716/WP11271.PDF</u>
- 139. Potential for biofuel feedstock in Kenya. <u>http://dx.doi.org/10.5716/WP11272.PDF</u>
- 140. Impact of fertilizer trees on maize production and food security in six districts of Malawi. http://dx.doi.org/10.5716/WP11281.PDF

- 141. Fortalecimiento de capacidades para la gestión del Santuario Nacional Pampa Hermosa: Construyendo las bases para un manejo adaptativo para el desarrollo local. Memorias del Proyecto. <u>http://dx.doi.org/10.5716/WP12005.PDF</u>
- 142. Understanding rural institutional strengthening: A cross-level policy and institutional framework for sustainable development in Kenya <u>http://dx.doi.org/10.5716/WP12012.PDF</u>
- 143. Climate change vulnerability of agroforestry <u>http://dx.doi.org/10.5716/WP16722.PDF</u>
- 144. Rapid assesment of the inner Niger delta of Mali http://dx.doi.org/10.5716/WP12021.PDF
- 145. Designing an incentive program to reduce on-farm deforestationin the East Usambara Mountains, Tanzania <u>http://dx.doi.org/10.5716/WP12048.PDF</u>
- 146. Extent of adoption of conservation agriculture and agroforestry in Africa: the case of Tanzania, Kenya, Ghana, and Zambia <u>http://dx.doi.org/10.5716/WP12049.PDF</u>
- 147. Policy incentives for scaling up conservation agriculture with trees in Africa: the case of Tanzania, Kenya, Ghana and Zambia <u>http://dx.doi.org/10.5716/WP12050.PDF</u>
- 148. Commoditized or co-invested environmental services? Rewards for environmental services scheme: River Care program Way Besai watershed, Lampung, Indonesia. <u>http://dx.doi.org/10.5716/WP12051.PDF</u>
- 149. Assessment of the headwaters of the Blue Nile in Ethiopia. http://dx.doi.org/10.5716/WP12160.PDF
- 150. Assessment of the uThukela Watershed, Kwazaulu. <u>http://dx.doi.org/10.5716/WP12161.PDF</u>
- 151. Assessment of the Oum Zessar Watershed of Tunisia. <u>http://dx.doi.org/10.5716/WP12162.PDF</u>
- 152. Assessment of the Ruwenzori Mountains in Uganda. <u>http://dx.doi.org/10.5716/WP12163.PDF</u>
- 153. History of agroforestry research and development in Viet Nam. Analysis of research opportunities and gaps. <u>http://dx.doi.org/10.5716/WP12052.PDF</u>
- 154. REDD+ in Indonesia: a Historical Perspective. <u>http://dx.doi.org/10.5716/WP12053.PDF</u>
- 155. Agroforestry and Forestry in Sulawesi series: Livelihood strategies and land use system dynamics in South Sulawesi <u>http://dx.doi.org/10.5716/WP12054.PDF</u>
- 156. Agroforestry and Forestry in Sulawesi series: Livelihood strategies and land use system dynamics in Southeast Sulawesi. <u>http://dx.doi.org/10.5716/WP12055.PDF</u>
- 157. Agroforestry and Forestry in Sulawesi series: Profitability and land-use systems in South and Southeast Sulawesi. <u>http://dx.doi.org/10.5716/WP12056.PDF</u>
- 158. Agroforestry and Forestry in Sulawesi series: Gender, livelihoods and land in South and Southeast Sulawesi <u>http://dx.doi.org/10.5716/WP12057.PDF</u>
- 159. Agroforestry and Forestry in Sulawesi series: Agroforestry extension needs at the community level in AgFor project sites in South and Southeast Sulawesi, Indonesia. http://dx.doi.org/10.5716/WP12058.PDF

160. Agroforestry and Forestry in Sulawesi series: Rapid market appraisal of agricultural, plantation and forestry commodities in South and Southeast Sulawesi. <u>http://dx.doi.org/10.5716/WP12059.PDF</u>

2013

- 161. Diagnosis of farming systems in the Agroforestry for Livelihoods of Smallholder farmers in Northwestern Viet Nam project <u>http://dx.doi.org/10.5716/WP13033.PDF</u>
- 162. Ecosystem vulnerability to climate change: a literature review. http://dx.doi.org/10.5716/WP13034.PDF
- 163. Local capacity for implementing payments for environmental services schemes: lessons from the RUPES project in northeastern Viet Nam <u>http://dx.doi.org/10.5716/WP13046.PDF</u>
- 164. Seri Agroforestri dan Kehutanan di Sulawesi: Agroforestry dan Kehutanan di Sulawesi: Strategi mata pencaharian dan dinamika sistem penggunaan lahan di Sulawesi Selatan <u>http://dx.doi.org/10.5716/WP13040.PDF</u>
- 165. Seri Agroforestri dan Kehutanan di Sulawesi: Mata pencaharian dan dinamika sistem penggunaan lahan di Sulawesi Tenggara <u>http://dx.doi.org/10.5716/WP13041.PDF</u>
- 166. Seri Agroforestri dan Kehutanan di Sulawesi: Profitabilitas sistem penggunaan lahan di Sulawesi Selatan dan Sulawesi Tenggara <u>http://dx.doi.org/10.5716/WP13042.PDF</u>
- 167. Seri Agroforestri dan Kehutanan di Sulawesi: Gender, mata pencarian dan lahan di Sulawesi Selatan dan Sulawesi Tenggara <u>http://dx.doi.org/10.5716/WP13043.PDF</u>
- 168. Seri Agroforestri dan Kehutanan di Sulawesi: Kebutuhan penyuluhan agroforestri pada tingkat masyarakat di lokasi proyek AgFor di Sulawesi Selatan dan Tenggara, Indonesia. http://dx.doi.org/10.5716/WP13044.PDF
- 169. Seri Agroforestri dan Kehutanan di Sulawesi: Laporan hasil penilaian cepat untuk komoditas pertanian, perkebunan dan kehutanan di Sulawesi Selatan dan Tenggara <u>http://dx.doi.org/10.5716/WP13045.PDF</u>
- 170. Agroforestry, food and nutritional security <u>http://dx.doi.org/10.5716/WP13054.PDF</u>
- 171. Stakeholder Preferences over Rewards for Ecosystem Services: Implications for a REDD+ Benefit Distribution System in Viet Nam <u>http://dx.doi.org/10.5716/WP13057.PDF</u>
- 172. Payments for ecosystem services schemes: project-level insights on benefits for ecosystems and the rural poor <u>http://dx.doi.org/10.5716/WP13001.PDF</u>
- 173. Good practices for smallholder teak plantations: keys to success http://dx.doi.org/10.5716/WP13246.PDF
- 174. Market analysis of selected agroforestry products in the Vision for Change Project intervention Zone, Côte d'Ivoire <u>http://dx.doi.org/10.5716/WP13249.PDF</u>
- 175. Rattan futures in Katingan: why do smallholders abandon or keep their gardens in Indonesia's 'rattan district'? <u>http://dx.doi.org/10.5716/WP13251.PDF</u>
- 176. Management along a gradient: the case of Southeast Sulawesi's cacao production landscapes <u>http://dx.doi.org/10.5716/WP13265.PDF</u>

- 177. Are trees buffering ecosystems and livelihoods in agricultural landscapes of the Lower Mekong Basin? Consequences for climate-change adaptation. <u>http://dx.doi.org/10.5716/WP14047.PDF</u>
- 178. Agroforestry, livestock, fodder production and climate change adaptation and mitigation in East Africa: issues and options. <u>http://dx.doi.org/10.5716/WP14050.PDF</u>
- 179. Trees on farms: an update and reanalysis of agroforestry's global extent and socio-ecological characteristics. <u>http://dx.doi.org/10.5716/WP14064.PDF</u>

- 180. Beyond reforestation: an assessment of Vietnam's REDD+ readiness. http://dx.doi.org/10.5716/WP14097.PDF
- 181. Farmer-to-farmer extension in Kenya: the perspectives of organizations using the approach. <u>http://dx.doi.org/10.5716/WP14380.PDF</u>
- 182. Farmer-to-farmer extension in Cameroon: a survey of extension organizations. http://dx.doi.org/10.5716/WP14383.PDF
- 183. Farmer-to-farmer extension approach in Malawi: a survey of organizations: a survey of organizations <u>http://dx.doi.org/10.5716/WP14391.PDF</u>
- 184. Seri Agroforestri dan Kehutanan di Sulawesi: Kuantifikasi jasa lingkungan air dan karbon pola agroforestri pada hutan rakyat di wilayah sungai Jeneberang
- 185. Options for Climate-Smart Agriculture at Kaptumo Site in Kenya<u>http://dx.doi.org/10.5716/WP14394.PDF</u>

- 186. Agroforestry for Landscape Restoration and Livelihood Development in Central Asia http://dx.doi.org/10.5716/WP14143.PDF
- 187. "Projected Climate Change and Impact on Bioclimatic Conditions in the Central and South-Central Asia Region" <u>http://dx.doi.org/10.5716/WP14144.PDF</u>
- 188. Land Cover Changes, Forest Loss and Degradation in Kutai Barat, Indonesia. http://dx.doi.org/10.5716/WP14145.PDF
- 189. The Farmer-to-Farmer Extension Approach in Malawi: A Survey of Lead Farmers. http://dx.doi.org/10.5716/WP14152.PDF
- 190. Evaluating indicators of land degradation and targeting agroforestry interventions in smallholder farming systems in Ethiopia. <u>http://dx.doi.org/10.5716/WP14252.PDF</u>
- 191. Land health surveillance for identifying land constraints and targeting land management options in smallholder farming systems in Western Cameroon
- 192. Land health surveillance in four agroecologies in Malawi
- 193. Cocoa Land Health Surveillance: an evidence-based approach to sustainable management of cocoa landscapes in the Nawa region, South-West Côte d'Ivoire <u>http://dx.doi.org/10.5716/WP14255.PDF</u>
- 194. Situational analysis report: Xishuangbanna autonomous Dai Prefecture, Yunnan Province, China. http://dx.doi.org/10.5716/WP14255.PDF
- 195. Farmer-to-farmer extension: a survey of lead farmers in Cameroon. http://dx.doi.org/10.5716/WP15009.PDF
- 196. From transition fuel to viable energy source Improving sustainability in the sub-Saharan charcoal sector http://dx.doi.org/10.5716/WP15011.PDF
- 197. Mobilizing Hybrid Knowledge for More Effective Water Governance in the Asian Highlands <u>http://dx.doi.org/10.5716/WP15012.PDF</u>
- 198. Water Governance in the Asian Highlands <u>http://dx.doi.org/10.5716/WP15013.PDF</u>
- 199. Assessing the Effectiveness of the Volunteer Farmer Trainer Approach in Dissemination of Livestock Feed Technologies in Kenya vis-à-vis other Information Sources <u>http://dx.doi.org/10.5716/WP15022.PDF</u>
- 200. The rooted pedon in a dynamic multifunctional landscape: Soil science at the World Agroforestry Centre <u>http://dx.doi.org/10.5716/WP15023.PDF</u>
- 201. Characterising agro-ecological zones with local knowledge. Case study: Huong Khe district, Ha Tinh, Viet Nam <u>http://dx.doi.org/10.5716/WP15050.PDF</u>

- 202. Looking back to look ahead: Insight into the effectiveness and efficiency of selected advisory approaches in the dissemination of agricultural technologies indicative of Conservation Agriculture with Trees in Machakos County, Kenya. <u>http://dx.doi.org/10.5716/WP15065.PDF</u>
- 203. Pro-poor Biocarbon Projects in Eastern Africa Economic and Institutional Lessons. http://dx.doi.org/10.5716/WP15022.PDF
- 204. Projected climate change impacts on climatic suitability and geographical distribution of banana and coffee plantations in Nepal. <u>http://dx.doi.org/10.5716/WP15294.PDF</u>
- 205. Agroforestry and Forestry in Sulawesi series: Smallholders' coffee production and marketing in Indonesia. A case study of two villages in South Sulawesi Province. <u>http://dx.doi.org/10.5716/WP15690.PDF</u>
- 206. Mobile phone ownership and use of short message service by farmer trainers: a case study of Olkalou and Kaptumo in Kenya <u>http://dx.doi.org/10.5716/WP15691.PDF</u>
- 207. Associating multivariate climatic descriptors with cereal yields: a case study of Southern Burkina Faso <u>http://dx.doi.org/10.5716/WP15273.PDF</u>
- 208. Preferences and adoption of livestock feed practices among farmers in dairy management groups in Kenya http://dx.doi.org/10.5716/WP15675.PDF
- 209. Scaling up climate-smart agriculture: lessons learned from South Asia and pathways for success http://dx.doi.org/10.5716/WP15720.PDF
- 210. Agroforestry and Forestry in Sulawesi series: Local perceptions of forest ecosystem services and collaborative formulation of reward mechanisms in South and Southeast Sulawesi <u>http://dx.doi.org/10.5716/WP15721.PDF</u>
- 211. Potential and challenges in implementing the co-investment of ecosystem services scheme in Buol District, Indonesia. <u>http://dx.doi.org/10.5716/WP15722.PDF</u>
- 212. Tree diversity and its utilization by the local community in Buol District, Indonesia http://dx.doi.org/10.5716/WP15723.PDF
- 213 Vulnerability of smallholder farmers and their preferences on farming practices in Buol District, Indonesia <u>http://dx.doi.org/10.5716/WP15724.PDF</u>
- 214. Dynamics of Land Use/Cover Change and Carbon Emission in Buol District, Indonesia http://dx.doi.org/10.5716/WP15725.PDF
- 215. Gender perspective in smallholder farming practices in Lantapan, Phillippines. http://dx.doi.org/10.5716/WP15726.PDF
- 216. Vulnerability of smallholder farmers in Lantapan, Bukidnon. http://dx.doi.org/10.5716/WP15727.PDF
- 217. Vulnerability and adaptive capacity of smallholders in Ho Ho sub-watershed, north-central Viet Nam http://dx.doi.org/10.5716/WP15728.PDF
- 218. Local knowledge on the role of trees to enhance livelihoods and ecosystem services in Ho Ho Sub-watershed, north-central Viet Nam http://dx.doi.org/10.5716/WP15729.PDF
- 219. Landuse/cover change in Ho Ho Sub-watershed, north-central Viet Nam http://dx.doi.org/10.5716/WP15730.PDF

The World Agroforestry Centre is an autonomous, non-profit research organization whose vision is a rural transformation in the developing world as smallholder households increase their use of trees in agricultural landscapes to improve food security, nutrition, income, health, shelter, social cohesion, energy resources and environmental sustainability. The Centre generates science-based knowledge about the diverse roles that trees play in agricultural landscapes, and uses its research to advance policies and practices, and their implementation that benefit the poor and the environment. It aims to ensure that all this is achieved by enhancing the quality of its science work, increasing operational efficiency, building and maintaining strong partnerships, accelerating the use and impact of its research, and promoting greater cohesion, interdependence and alignment within the organization.



United Nations Avenue, Gigiri • PO Box 30677 • Nairobi, 00100 • Kenya Telephone: +254 20 7224000 or via USA +1 650 833 6645 Fax: +254 20 7224001 or via USA +1 650 833 6646 Email: worldagroforestry@cgiar.org • www.worldagroforestry.org

Southeast Asia Regional Program • Sindang Barang • Bogor 16680 PO Box 161 • Bogor 16001 • Indonesia Telephone: +62 251 8625415 • Fax: +62 251 8625416 • Email: icraf-indonesia@cgiar.org www.worldagroforestry.org/regions/southeast_asia blog.worldagroforestry.org